




Produced by the United States Geological Survey

World Geodetic System of 1984 (WGS84). Projection and

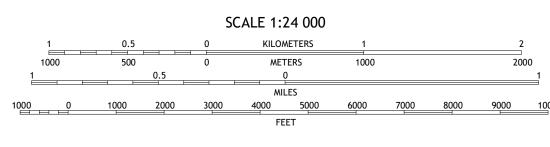
North American Datum of 1983 (NAD83)



U.S. National Grid 100,000 - m Square ID

CF

Grid Zone Designati 16S

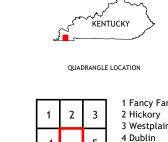


CONTOUR INTERVAL 10 FEET

NORTH AMERICAN VERTICAL DATUM OF 1988

This map was produced to conform with the

National Geospatial Program US Topo Product Standard.



ROAD CLASSIFICATION

US Route

4WD

Secondary Hwy

Interstate Route

Ramp