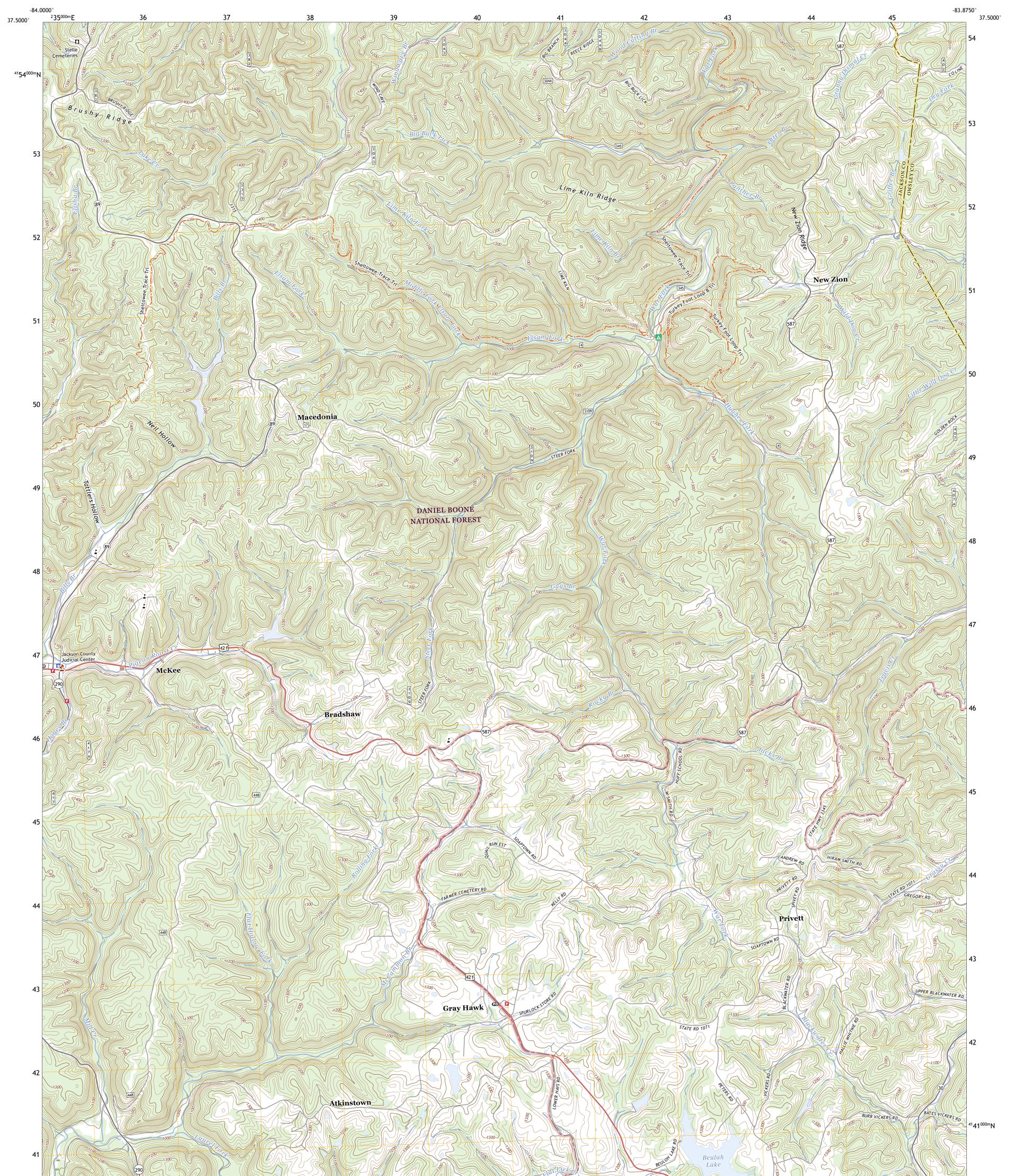
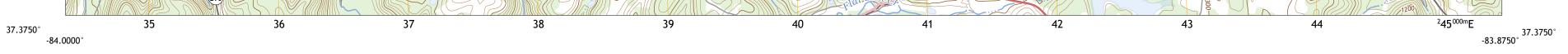


The National Map US Topo

ULST SPACE

MCKEE QUADRANGLE KENTUCKY 7.5-MINUTE SERIES

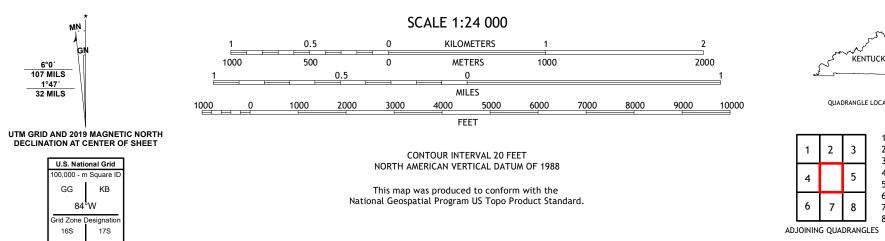


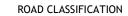


Produced by the United States Geological Survey North American Datum of 1983 (NAD83) World Geodetic System of 1984 (WGS84). Projection and 1 000-meter grid:Universal Transverse Mercator, Zone 165\175 This map is not a legal document. Boundaries may be generalized for this map scale. Private lands within government reservations may not be shown. Obtain permission before entering private lands.

Wetlands.....FWS National Wetlands Inventory 1984

84°W







KENTUCK

QUADRANGLE LOCATION

1 Alcorn 2 Leighton 3 Heidelberg

4 Sandgap 5 Sturgeon 6 Parrot 7 Tyner 8 Maulden

2 3

5

78

Check with local Forest Service unit for current travel conditions and restrictions.

