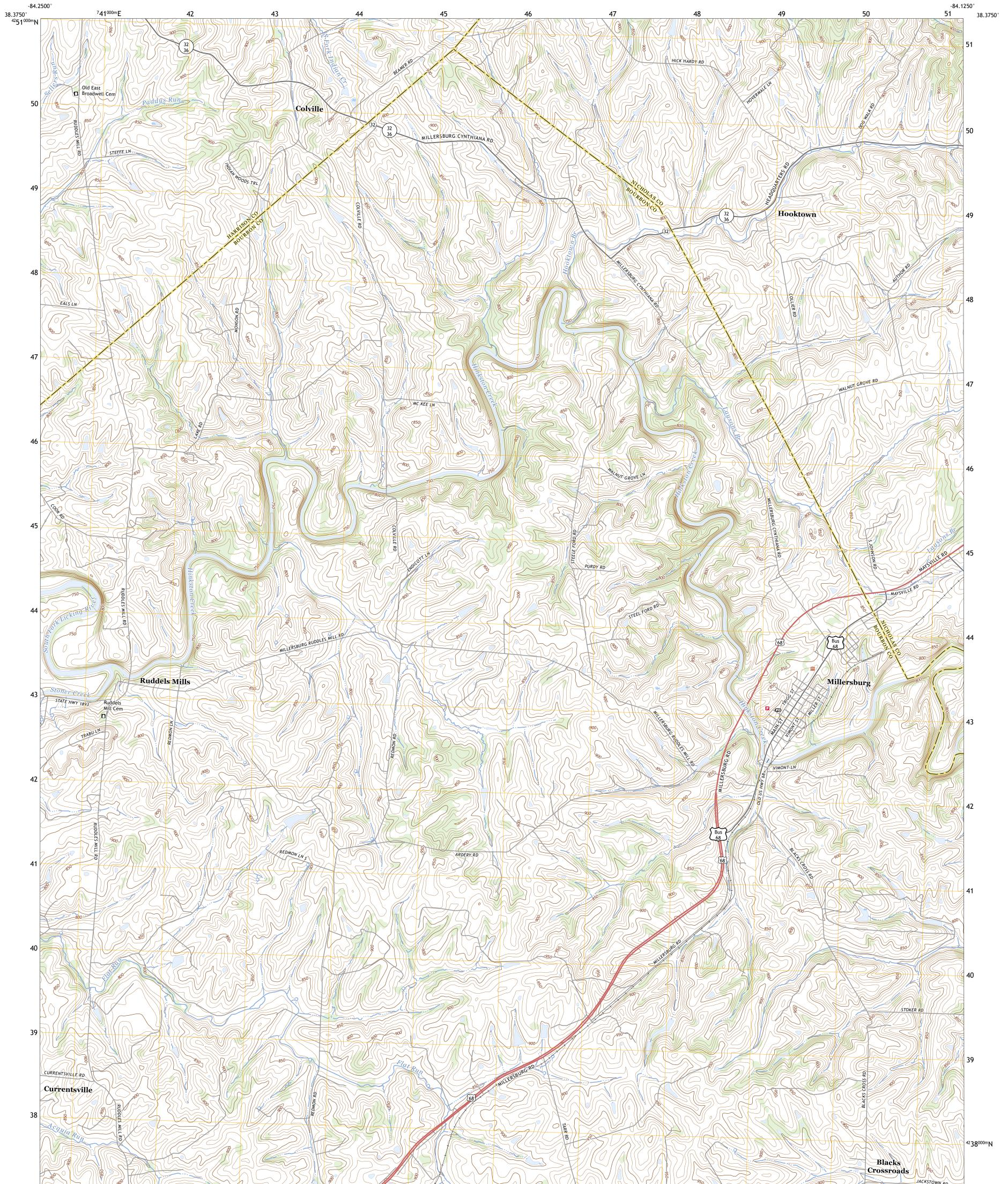
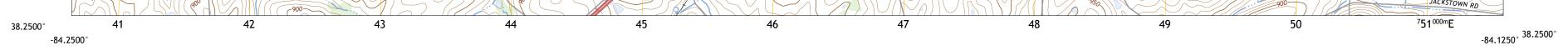


U.S. DEPARTMENT OF THE INTERIOR U.S. GEOLOGICAL SURVEY



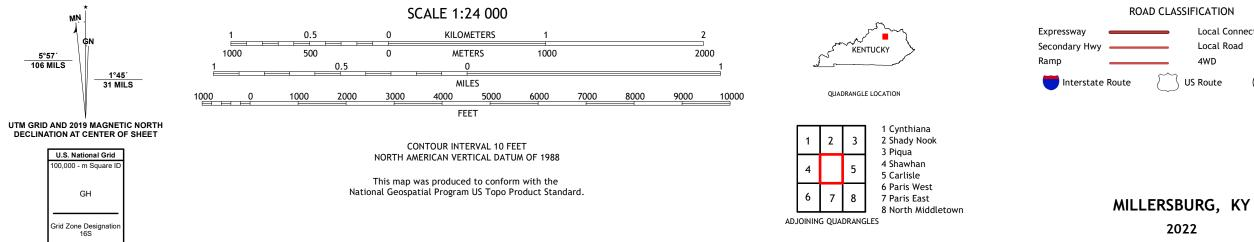
MILLERSBURG QUADRANGLE KENTUCKY 7.5-MINUTE SERIES

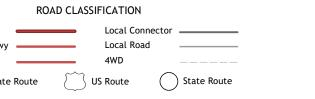




Produced by the United States Geological Survey North American Datum of 1983 (NAD83) World Geodetic System of 1984 (WGS84). Projection and 1 000-meter grid:Universal Transverse Mercator, Zone 165 This map is not a legal document. Boundaries may be generalized for this map scale. Private lands within government reservations may not be shown. Obtain permission before entering private lands.

......NAIP, May 2020 - July 2020U.S. Census Bureau, 2016GNIS, 1979 - 2022Rational Hydrography Dataset, 2000 - 2022National Elevation Dataset, 2002Multiple sources; see metadata file 2019 - 2021 Imagery..... Roads...... Names..... Hydrography..... Contours..... Boundaries.... Wetlands.... ..FWS National Wetlands Inventory 1985





2022

