

Wetlands

Produced by the United States Geological Survey

North American Datum of 1983 (NAD83) World Geodetic System of 1984 (WGS84). Projection and 1 000-meter grid:Universal Transverse Mercator, Zone 16S


entering private lands.

Hydrography.....

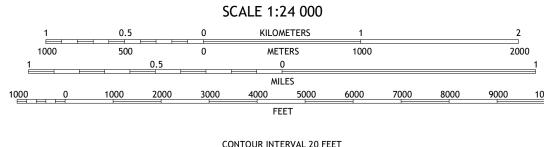
Imagery..... Roads..... Names.....

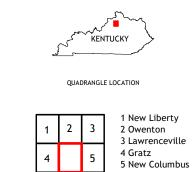
Boundaries....

Wetlands....



Grid Zone Designation





ADJOINING QUADRANGLES

6 Polsgrove 7 Switzer 8 Stamping Ground

