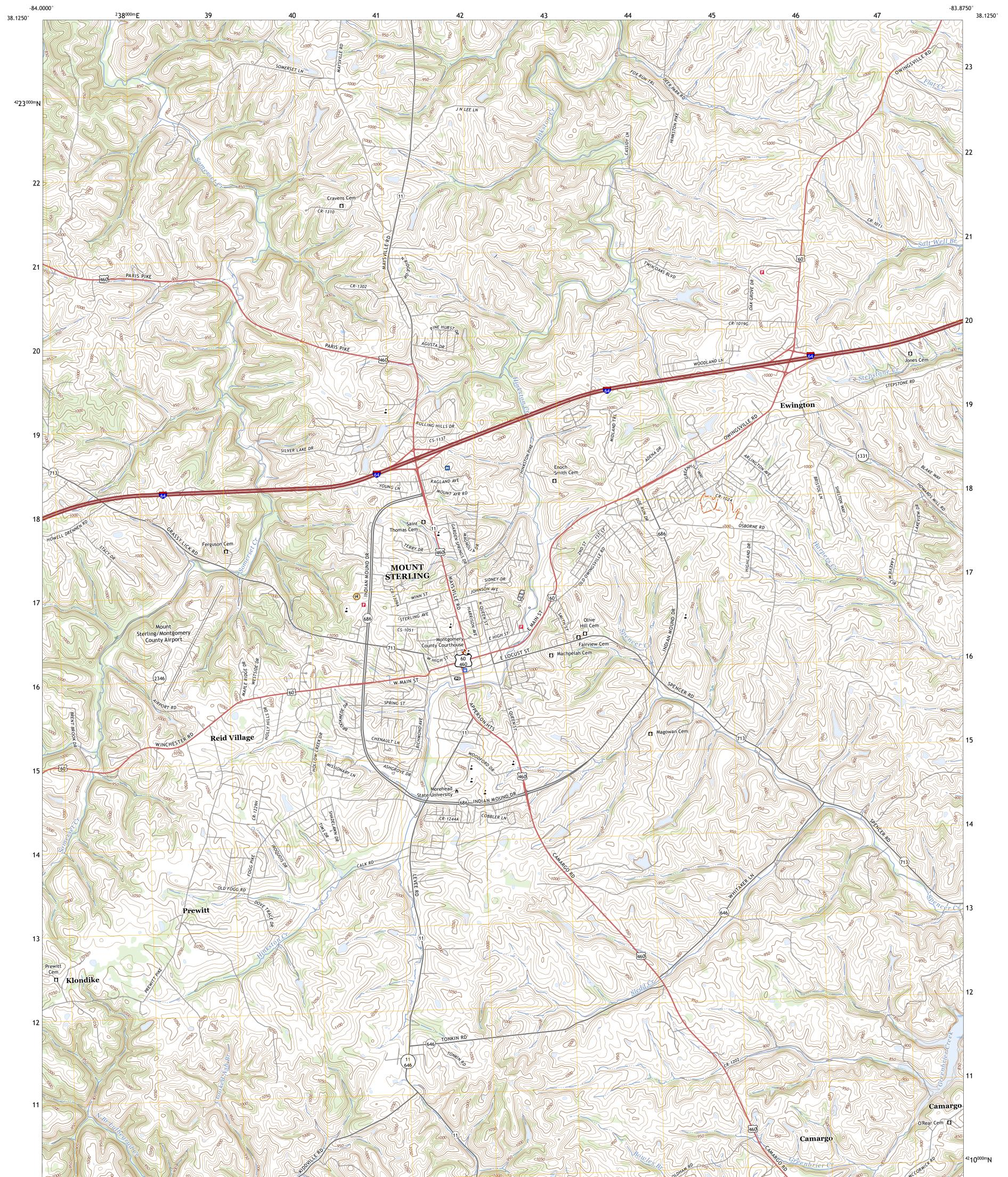
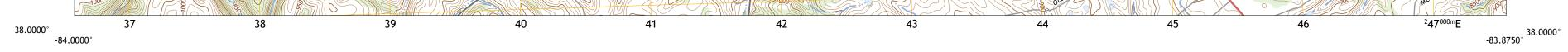




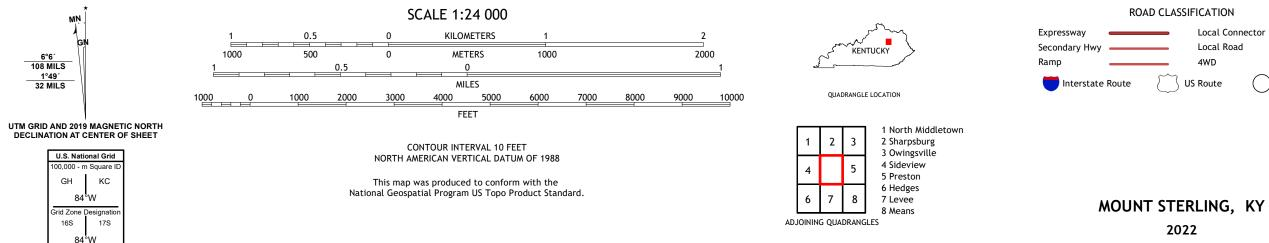
MOUNT STERLING QUADRANGLE KENTUCKY - MONTGOMERY COUNTY 7.5-MINUTE SERIES





Produced by the United States Geological Survey North American Datum of 1983 (NAD83) World Geodetic System of 1984 (WGS84). Projection and 1 000-meter grid:Universal Transverse Mercator, Zone 16S\17S This map is not a legal document. Boundaries may be generalized for this map scale. Private lands within government reservations may not be shown. Obtain permission before entering private lands.

Imagery.... Roads..... Names..... Hydrography..... Contours.. Boundaries.... ..FWS National Wetlands Inventory 1983 - 1984 Wetlands...



ROAD CLASSIFICATION Local Connector Local Road Secondary Hwy 🗕 \_\_\_\_\_ 4WD US Route State Route lnterstate Route

2022

