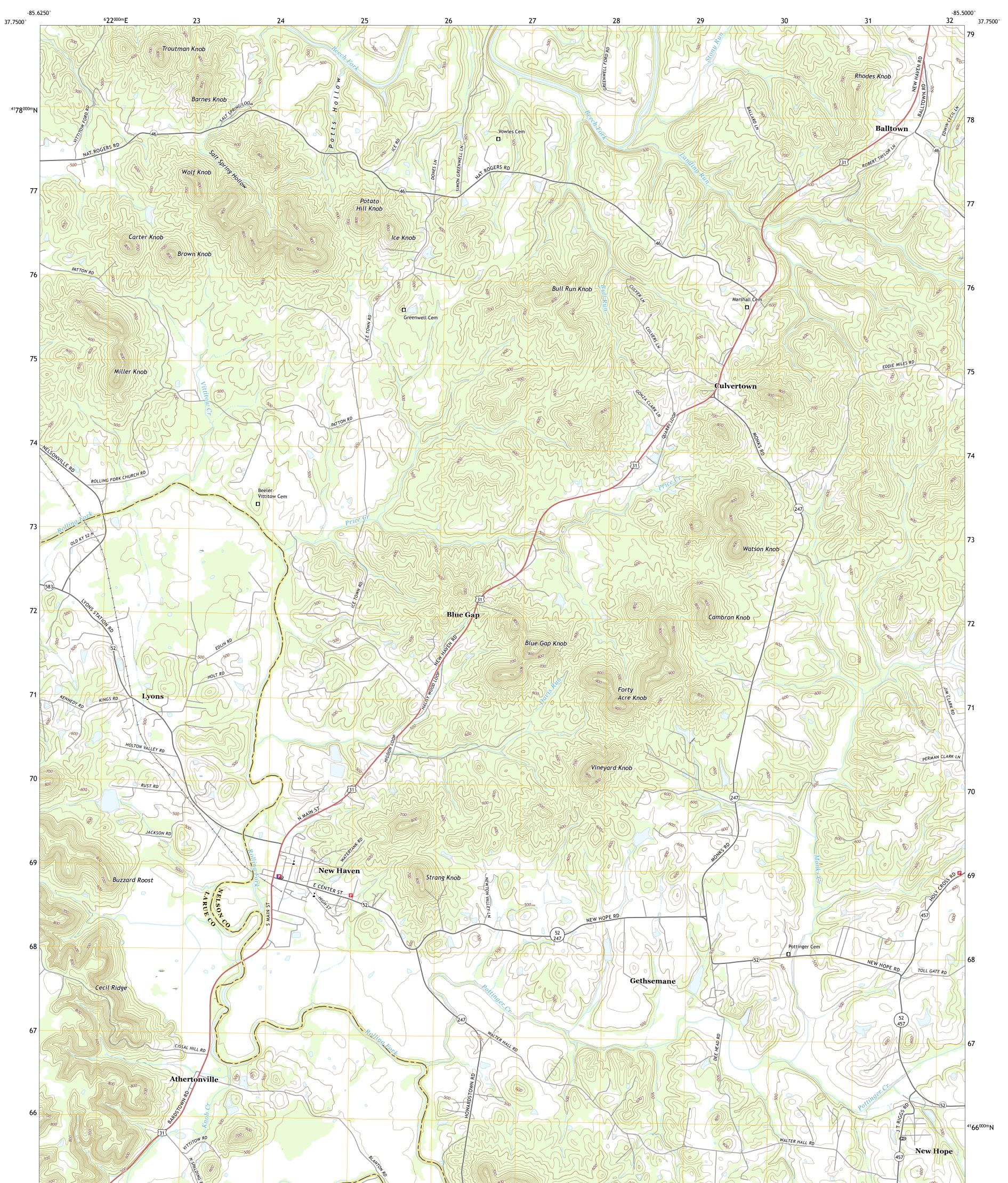



U.S. DEPARTMENT OF THE INTERIOR U.S. GEOLOGICAL SURVEY




NEW HAVEN QUADRANGLE KENTUCKY 7.5-MINUTE SERIES





Produced by the United States Geological Survey North American Datum of 1983 (NAD83) World Geodetic System of 1984 (WGS84). Projection and 1 000-meter grid:Universal Transverse Mercator, Zone 165 This map is not a legal document. Boundaries may be generalized for this map scale. Private lands within government reservations may not be shown. Obtain permission before entering private lands.

.....NAIP, May 2016 - September 2016 U.S. Census Bureau, 2016GNIS, 1979 - 2019National Hydrography Dataset, 1899 - 2018National Elevation Dataset, 2002Multiple sources; see metadata file 2017 - 2018 Imagery... Roads..... Names.... Hydrography..... Contours.. Boundaries... 1986 Wetlands... ..FWS National Wetlands Inventory



NSN. 7643016368432 NGA REF NO. US GS X 24 K 31 7 34

Local Connector

State Route

4WD