

Produced by the United States Geological Survey

North American Datum of 1983 (NAD83) World Geodetic System of 1984 (WGS84). Projection and 1 000-meter grid:Universal Transverse Mercator, Zone 16S

This map is not a legal document. Boundaries may be

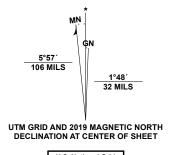
entering private lands.

Hydrography.....

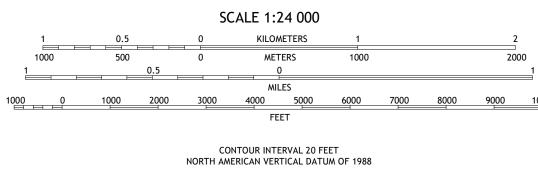
Imagery.... Roads..... Names.....

Boundaries...

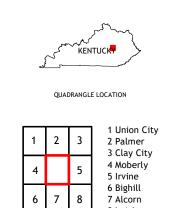
Wetlands...



GG KB



This map was produced to conform with the National Geospatial Program US Topo Product Standard.



ADJOINING QUADRANGLES

8 Leighton

