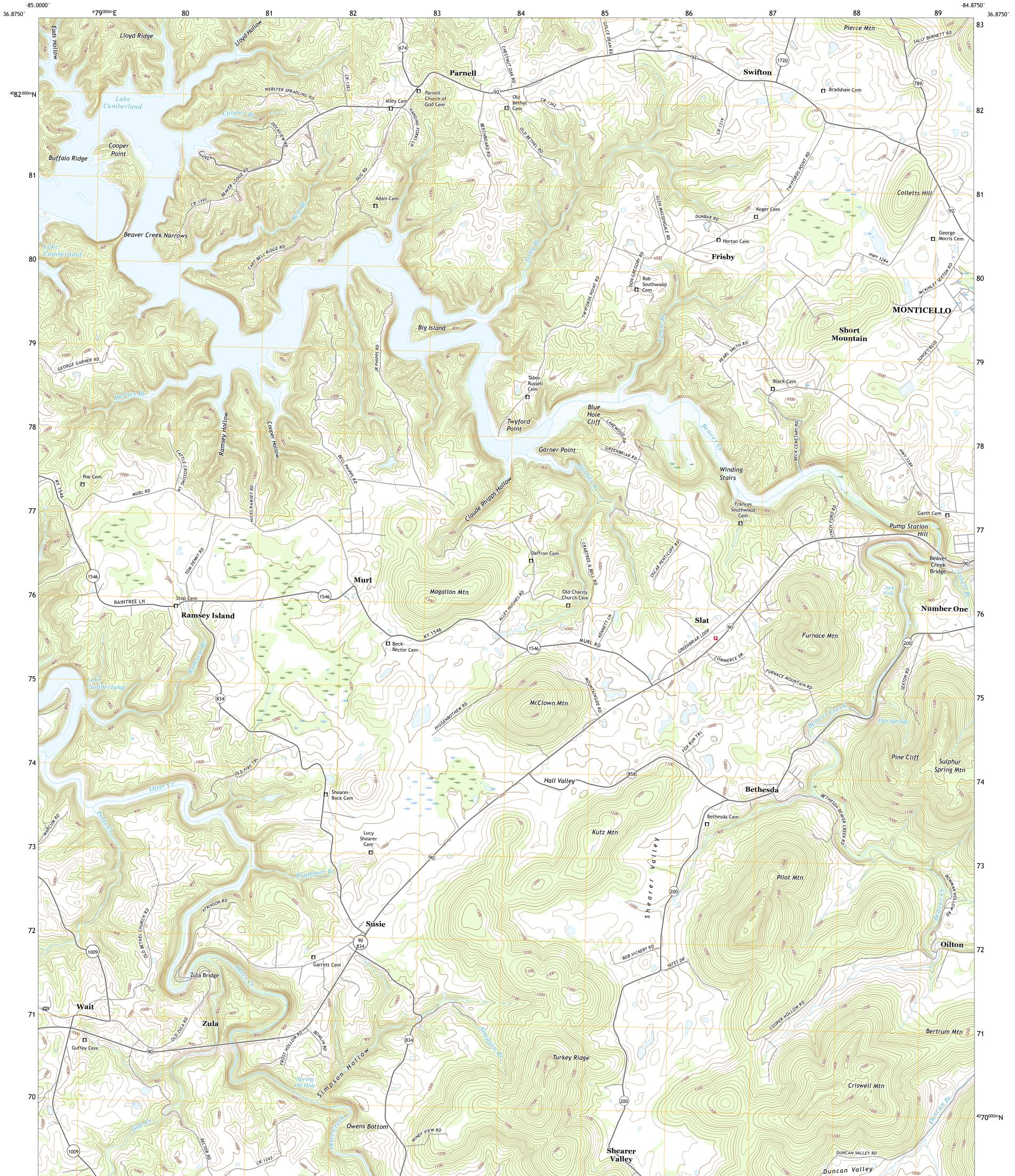
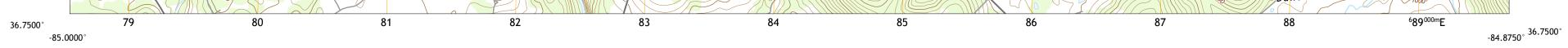


U.S. DEPARTMENT OF THE INTERIOR U.S. GEOLOGICAL SURVEY



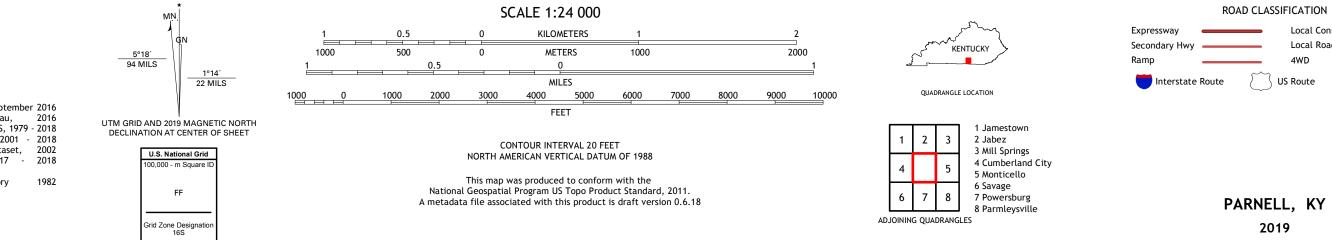
PARNELL QUADRANGLE KENTUCKY - WAYNE COUNTY 7.5-MINUTE SERIES





Produced by the United States Geological Survey North American Datum of 1983 (NAD83) World Geodetic System of 1984 (WGS84). Projection and 1 000-meter grid: Universal Transverse Mercator, Zone 16S This map is not a legal document. Boundaries may be generalized for this map scale. Private lands within government reservations may not be shown. Obtain permission before entering private lands.

......NAIP, May 2016 - September 2016 U.S. Census Bureau, 2016GNIS, 1979 - 2018 Imagery... Roads..... Names....National Hydrography Dataset, 2001 - 2018National Elevation Dataset, 2002Multiple sources; see metadata file 2017 - 2018 Hydrography..... Contours.. Boundaries... Wetlands... ..FWS National Wetlands Inventory



NSN. 7 6 4 3 0 1 6 3 6 8 4 7 4 NGA REF NO. US GSX24 K 34 2 9 5

Local Connector

State Route

Local Road

4WD