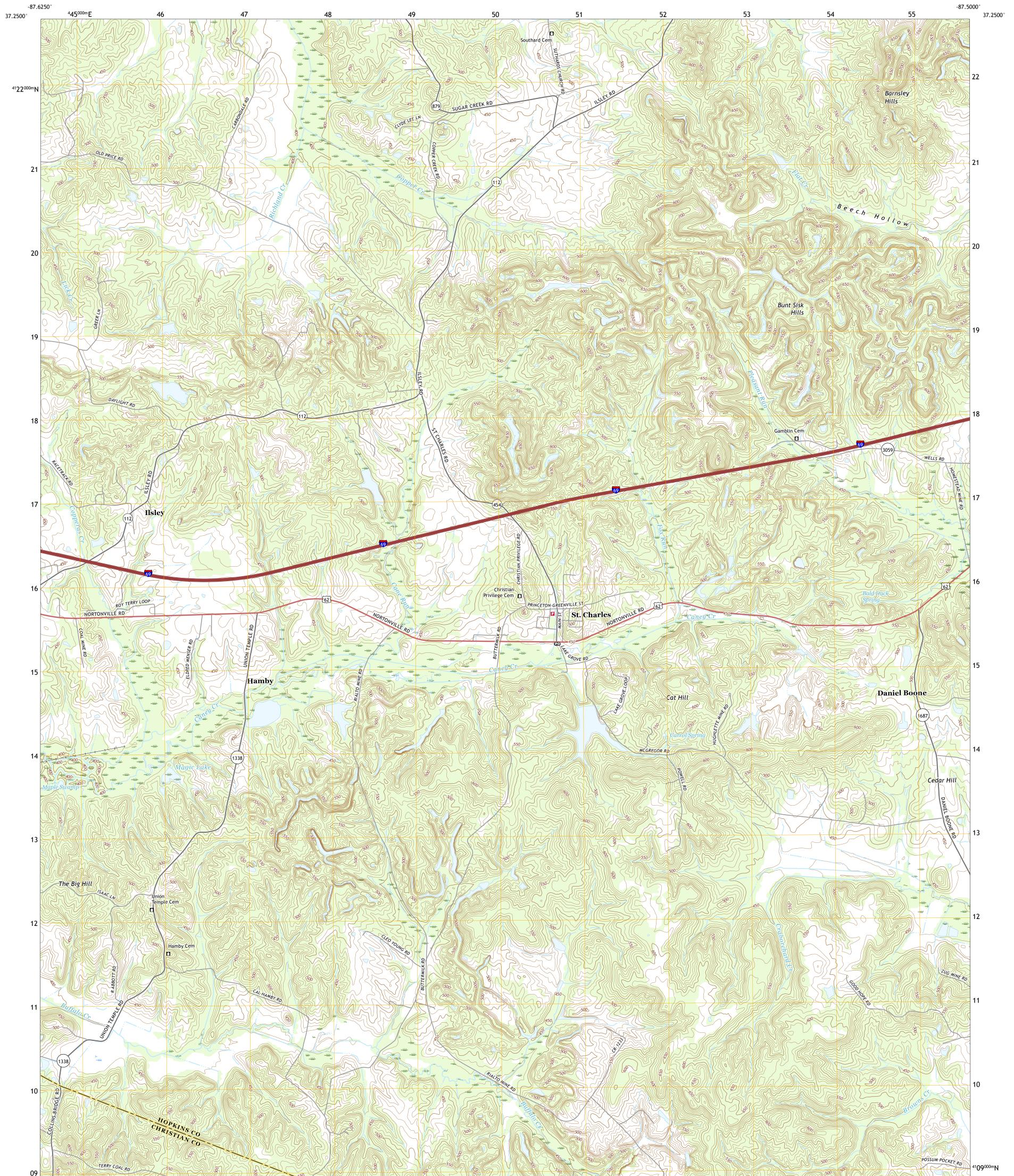
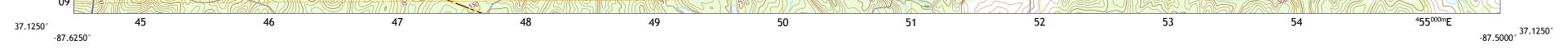


U.S. DEPARTMENT OF THE INTERIOR U.S. GEOLOGICAL SURVEY



SAINT CHARLES QUADRANGLE KENTUCKY 7.5-MINUTE SERIES





Produced by the United States Geological Survey North American Datum of 1983 (NAD83) World Geodetic System of 1984 (WGS84). Projection and 1 000-meter grid:Universal Transverse Mercator, Zone 16S This map is not a legal document. Boundaries may be generalized for this map scale. Private lands within government reservations may not be shown. Obtain permission before entering private lands.

 Imagery.......NAIP, May 2016 - September 2016

 Roads......U.S.
 Census

 Bureau,
 2015

 Names......GNIS, 1979 - 2018

 Hydrography......Sutional
 Hydrography Dataset,

 Contours.....Nutional
 Elevation

 Dataset,
 2002

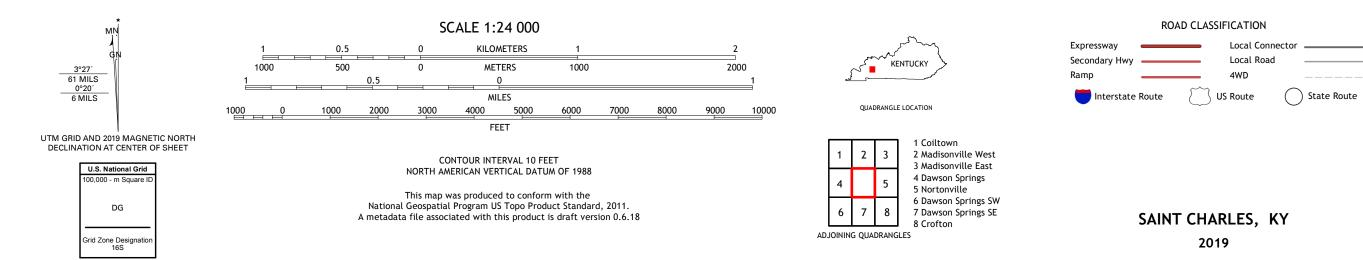
 Boundaries......Multiple
 sources;

 See
 metadata

 Wetlands......FWS
 National

 Wetlands
 Inventory

 1982



NSN. 7 6 4 3 0 1 6 3 6 8 5 3 0 NGA REF NO. US GSX 2 4 K 3 9 2 2 9