


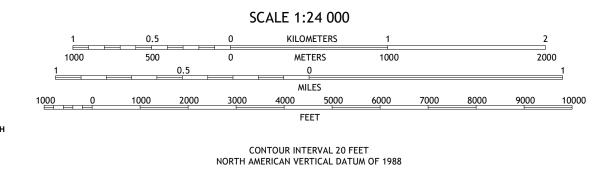
38.2500°

-83.8750°

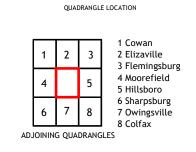


KC

Grid Zone Designation 17S



This map was produced to conform with the National Geospatial Program US Topo Product Standard.



KENTUCKY

38.2500° -83.7500°

²59^{000m}E