

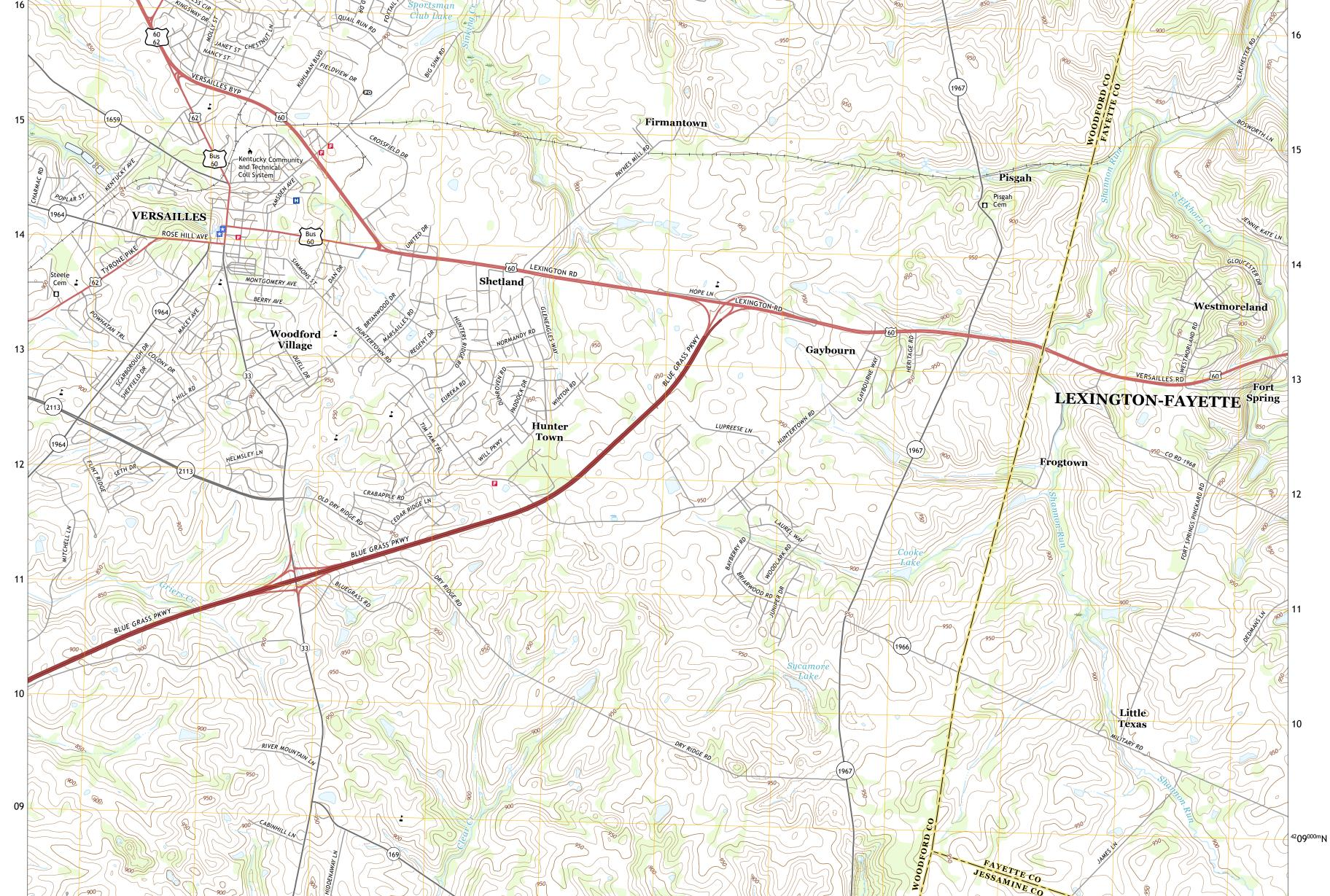
50 Big Sink WILLIAMS IN

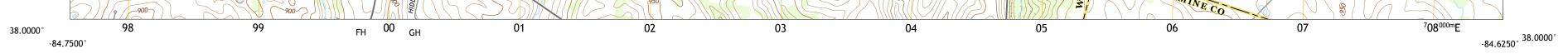
The National Map US Topo

U.S. DEPARTMENT OF THE INTERIOR

VERSAILLES QUADRANGLE KENTUCKY

17

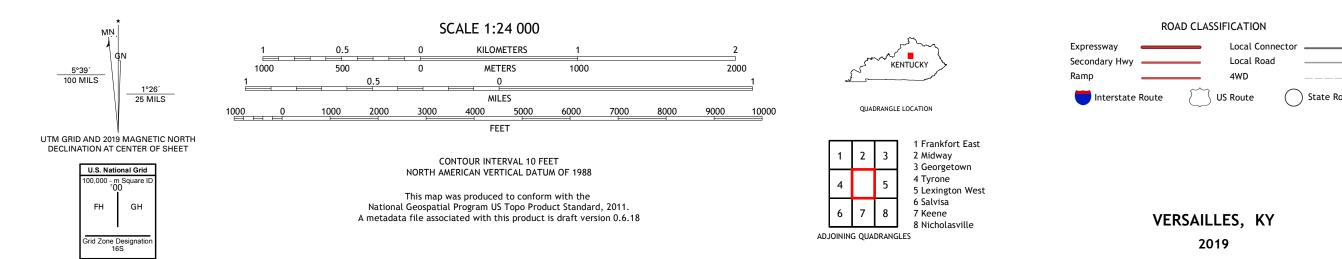




Produced by the United States Geological Survey North American Datum of 1983 (NAD83) World Geodetic System of 1984 (WGS84). Projection and 1 000-meter grid:Universal Transverse Mercator, Zone 16S This map is not a legal document. Boundaries may be generalized for this map scale. Private lands within government reservations may not be shown. Obtain permission before entering private lands.

17

Imagery.... Roads..... Names.....NAIP, May 2016 - September 2016 U.S. Census Bureau, 2016GNIS, 1979 - 2019National Hydrography Dataset, 2001 - 2018National Elevation Dataset, 2002Multiple sources; see metadata file 2017 - 2018 Hydrography..... Contours.. Boundaries... ..FWS Wetlands 1985 Wetlands... National Inventory



NSN. 7643016368619 NGA REF NO. US GS X 24 K 46833

State Route