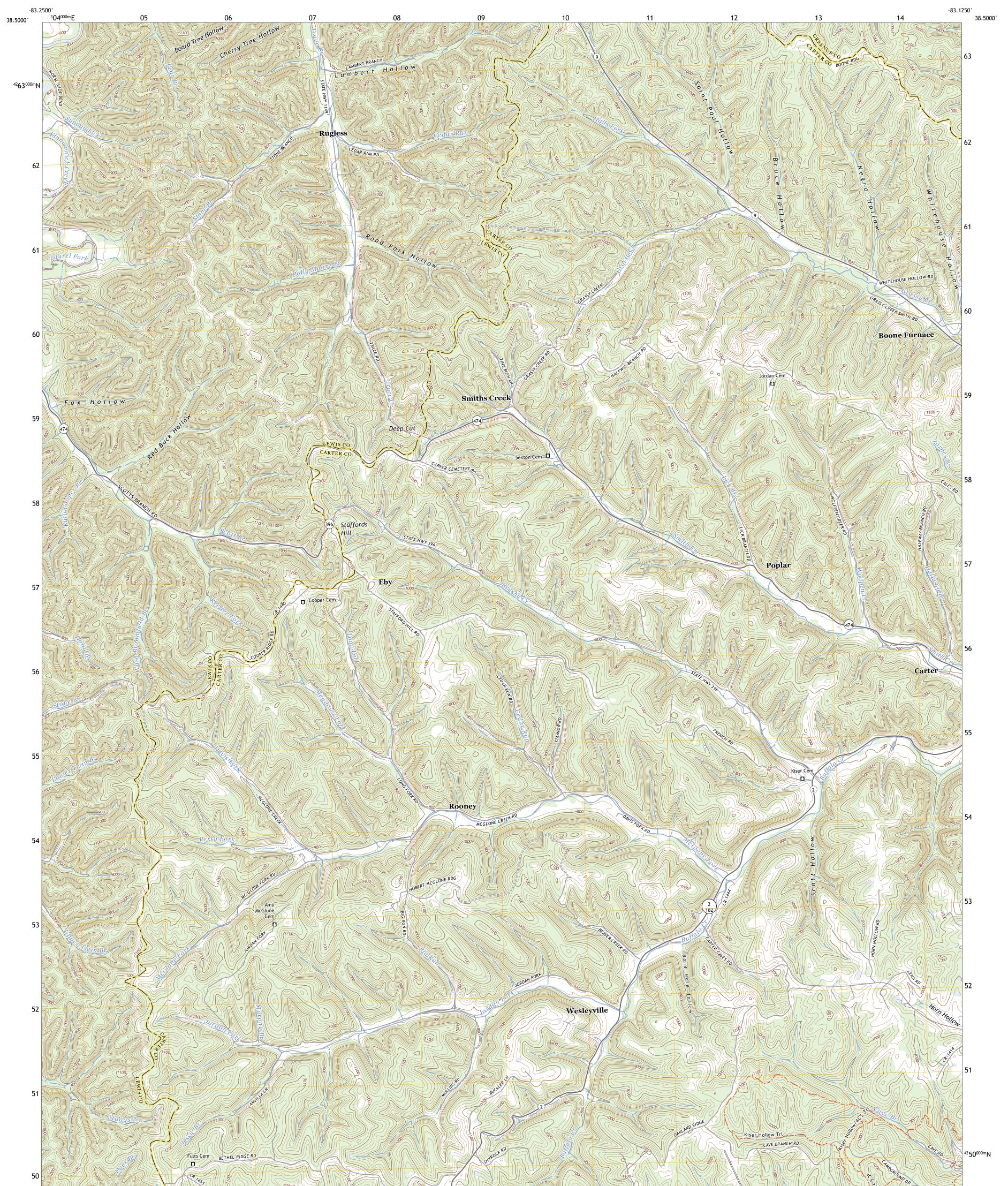
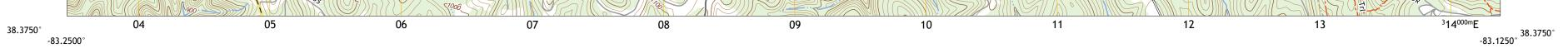




WESLEYVILLE QUADRANGLE KENTUCKY 7.5-MINUTE SERIES



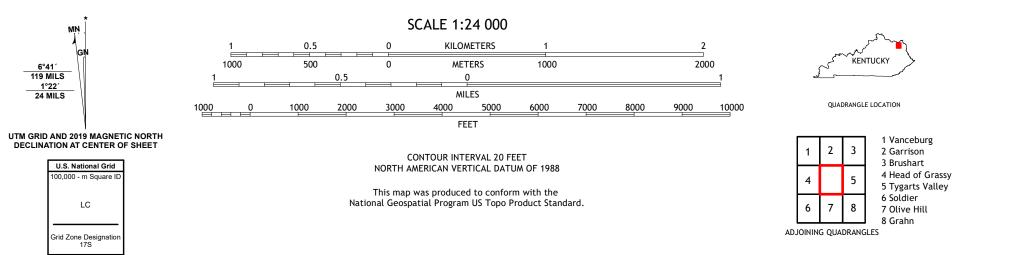


Produced by the United States Geological Survey North American Datum of 1983 (NAD83) World Geodetic System of 1984 (WGS84). Projection and 1 000-meter grid:Universal Transverse Mercator, Zone 175 This map is not a legal document. Boundaries may be generalized for this map scale. Private lands within government reservations may not be shown. Obtain permission before entering private lands.

Imagery.... Roads..... Names..... Hydrography..... Contours.. Boundaries.... Inventory 1982 Wetlands.... ..FWS National Wetlands

6°41′ 119 MILS

1°22′ 24 MILS



ROAD CLASSIFICATION Local Connector Expressway Local Road Secondary Hwy 🗕 _____ Ramp 4WD US Route State Route lnterstate Route

WESLEYVILLE, KY 2022

