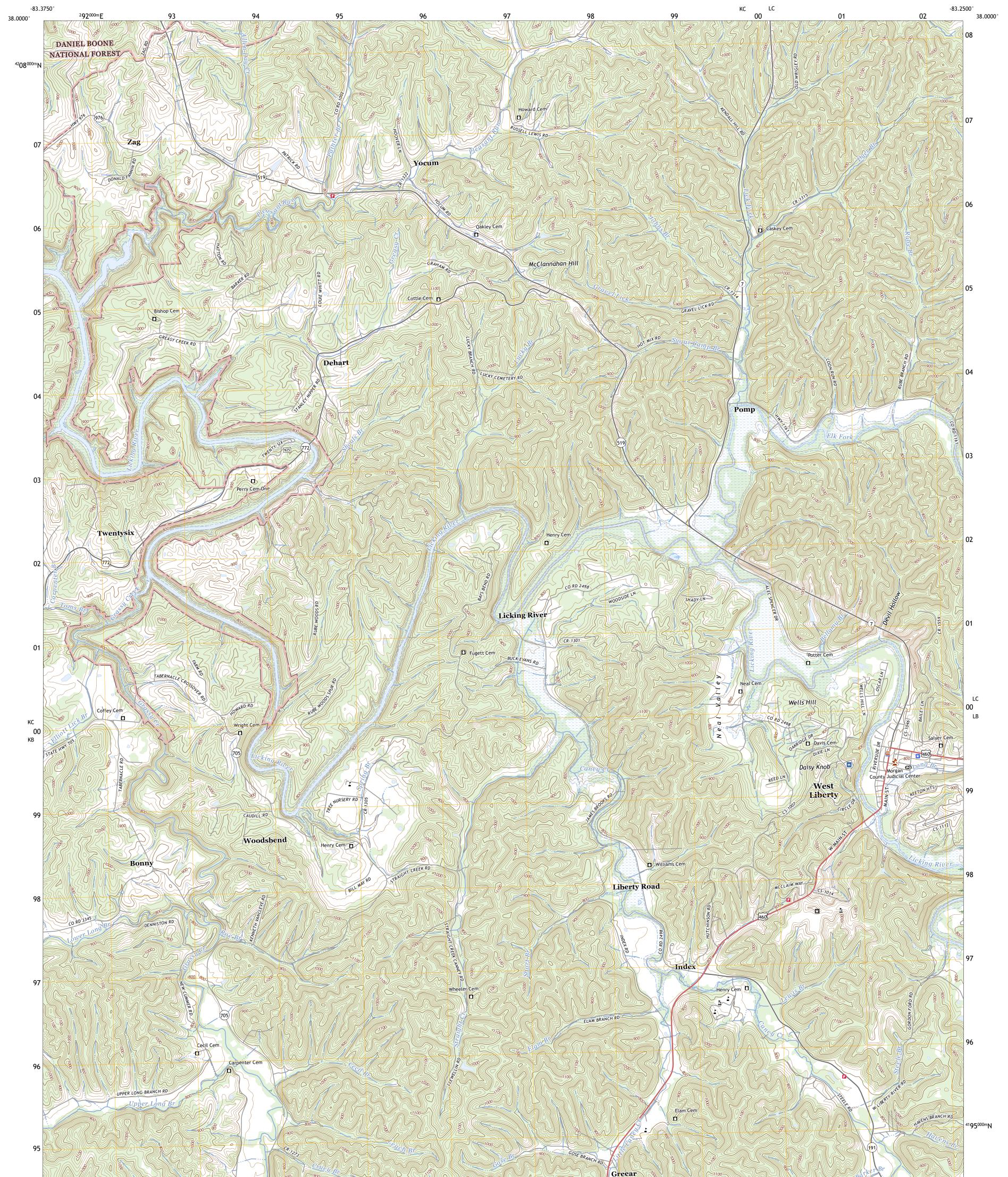




ULST SPACE

WEST LIBERTY QUADRANGLE KENTUCKY - MORGAN COUNTY 7.5-MINUTE SERIES

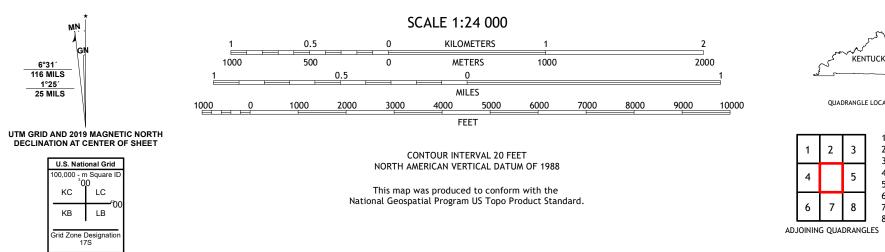





Produced by the United States Geological Survey North American Datum of 1983 (NAD83) World Geodetic System of 1984 (WGS84). Projection and 1 000-meter grid:Universal Transverse Mercator, Zone 175 This map is not a legal document. Boundaries may be generalized for this map scale. Private lands within government reservations may not be shown. Obtain permission before entering private lands.

Imagery.....NAIP, June 2020 - June 2020 Roads.....U.S. Census Bureau, 2016 Roads within US Forest Service Lands......FSTopo Data Names..... Hydrography... Contours..... Boundaries... Wetlands.....FWS National Wetlands Inventory 1983

6°31′ 116 MILS







KENTUCKY

QUADRANGLE LOCATION

3

5

78

1 Bangor 2 Wrigley

4 Ezel 5 Lenox

3 Sandy Hook

6 Hazel Green 7 Cannel City 8 White Oak

Check with local Forest Service unit for current travel conditions and restrictions.



