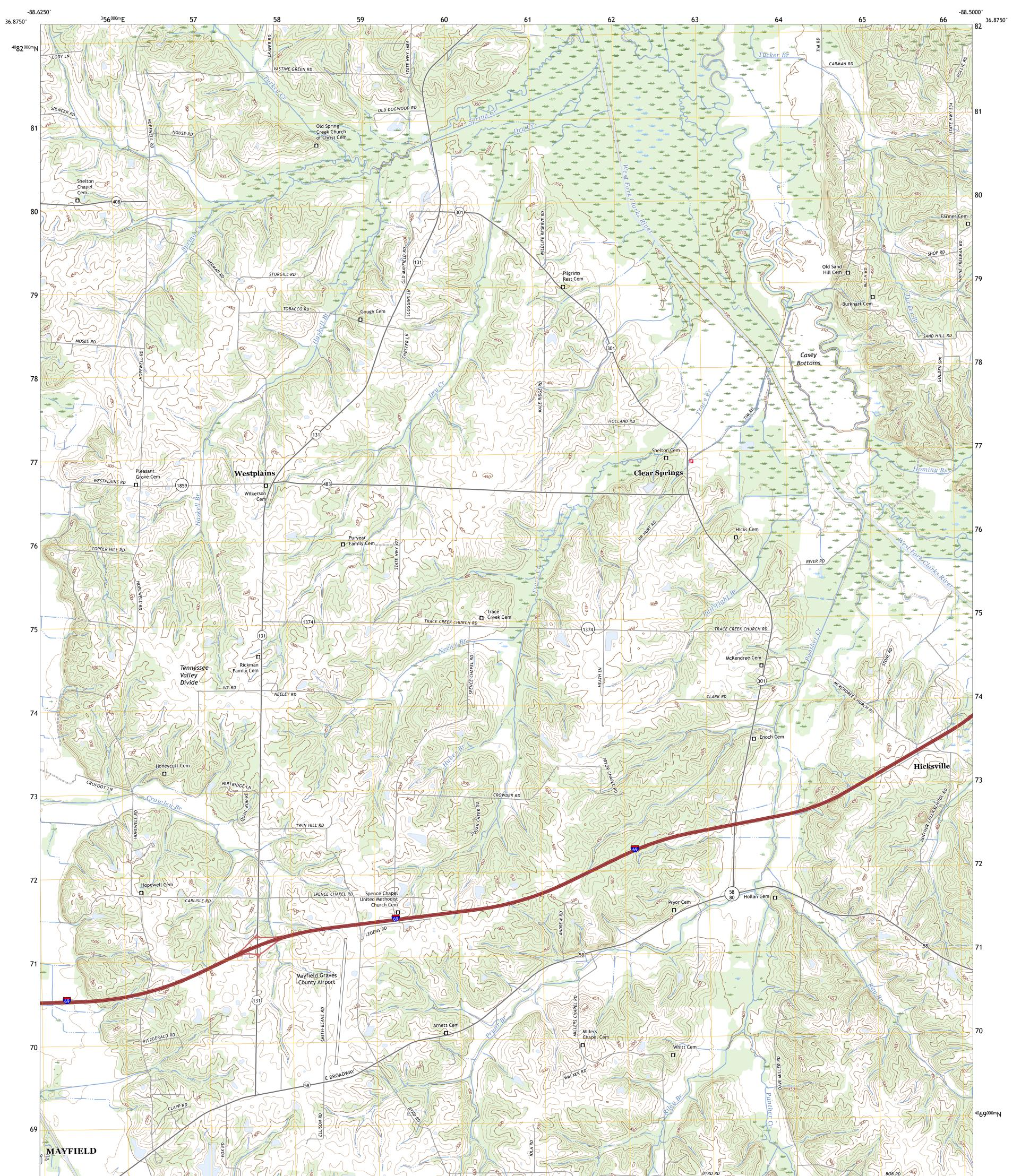


U.S. DEPARTMENT OF THE INTERIOR U.S. GEOLOGICAL SURVEY




WESTPLAINS QUADRANGLE KENTUCKY - GRAVES COUNTY 7.5-MINUTE SERIES



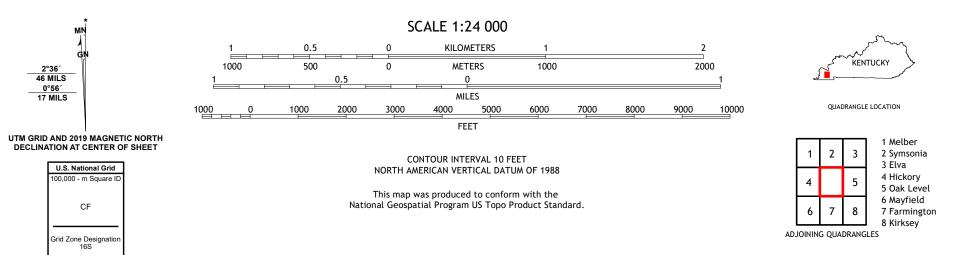


Produced by the United States Geological Survey North American Datum of 1983 (NAD83) World Geodetic System of 1984 (WGS84). Projection and 1 000-meter grid:Universal Transverse Mercator, Zone 16S This map is not a legal document. Boundaries may be generalized for this map scale. Private lands within government reservations may not be shown. Obtain permission before entering private lands.



2°36′ 46 MILS

0°56′ 17 MILS



ROAD CLASSIFICATION Expressway Local Connector ____ Local Road Secondary Hwy _____ Ramp 4WD US Route State Route lnterstate Route

WESTPLAINS, KY 2022

