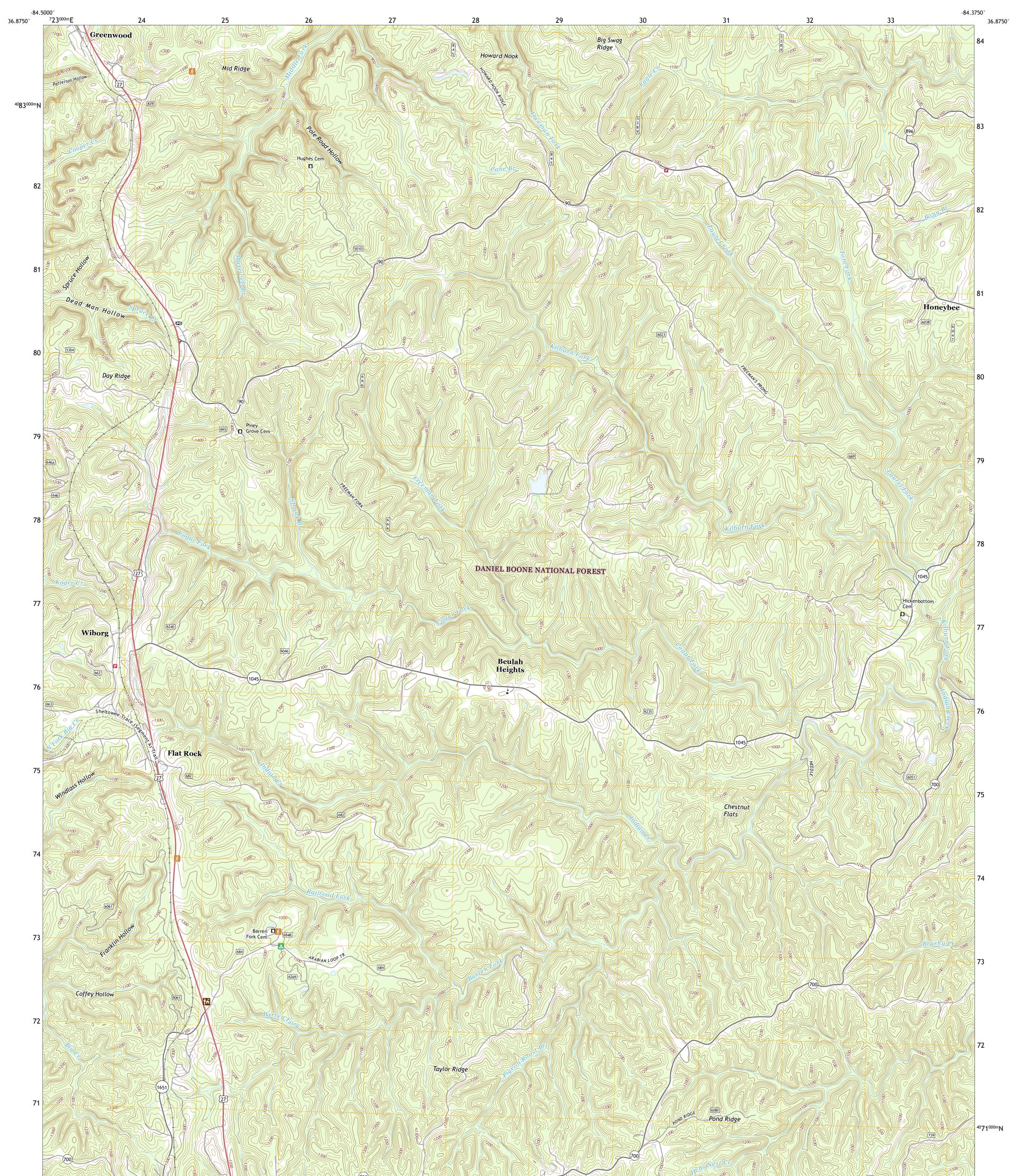




WIBORG QUADRANGLE KENTUCKY - MCCREARY COUNTY 7.5-MINUTE SERIES



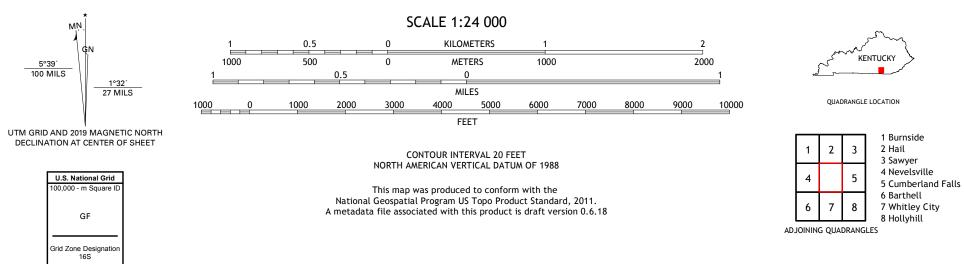


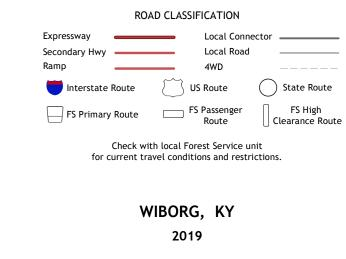
Produced by the United States Geological Survey North American Datum of 1983 (NAD83) World Geodetic System of 1984 (WGS84). Projection and 1 000-meter grid:Universal Transverse Mercator, Zone 16S This map is not a legal document. Boundaries may be generalized for this map scale. Private lands within government reservations may not be shown. Obtain permission before entering private lands.

..FWS National Wetlands 1981 Wetlands.... Inventory

MN.

5°39′ 100 MILS





## NSN. 7643016368643 NGA REF NO. US GS X 24 K 48939