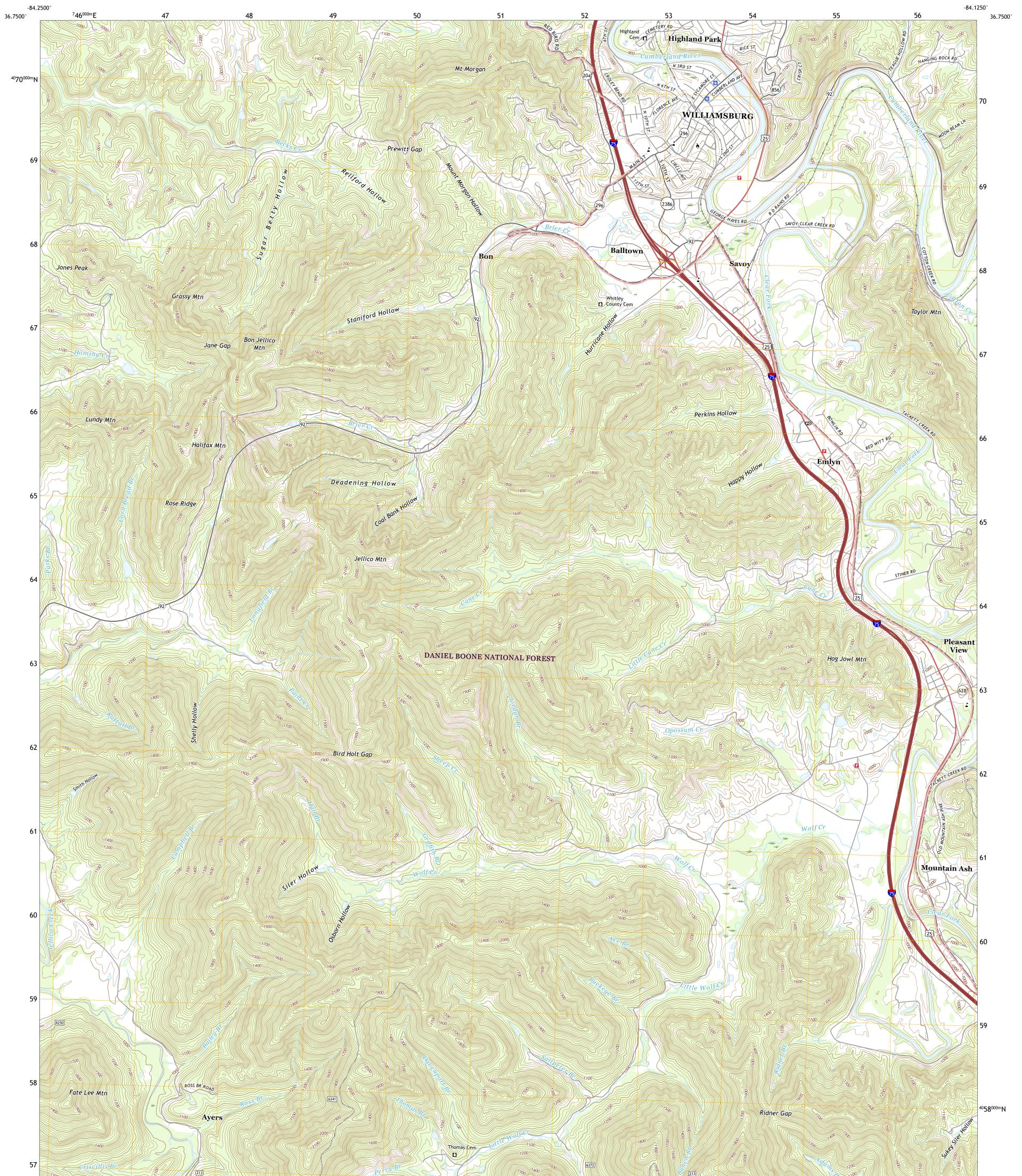


## U.S. DEPARTMENT OF THE INTERIOR U.S. GEOLOGICAL SURVEY



UTS STREET

WILLIAMSBURG QUADRANGLE KENTUCKY - WHITLEY COUNTY 7.5-MINUTE SERIES





Produced by the United States Geological Survey North American Datum of 1983 (NAD83) World Geodetic System of 1984 (WGS84). Projection and 1 000-meter grid:Universal Transverse Mercator, Zone 16S This map is not a legal document. Boundaries may be generalized for this map scale. Private lands within government reservations may not be shown. Obtain permission before entering private lands.


.....NAIP, May 2016 - September 2016 Imagery... Roads..... ..FWS National Wetlands Inventory 1981 Wetlands....

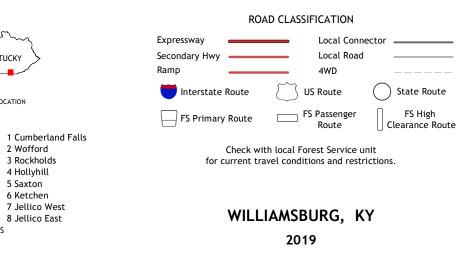
MN

5°48′ 103 MILS

ĠN

GF





2 Wofford

5 Saxton

6 Ketchen

7 Jellico West

8 Jellico East

3 Rockholds 4 Hollyhill

