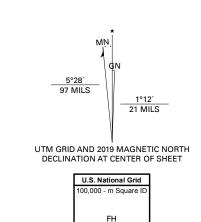


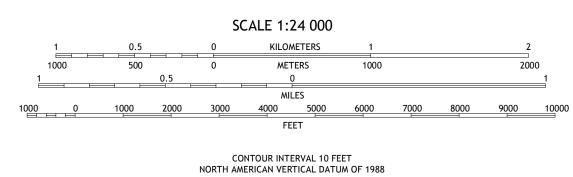
..FWS National Wetlands Inventory 1985 - 1986

-85.1250°

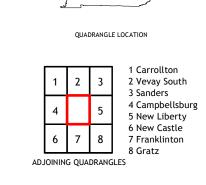
Wetlands...



Grid Zone Designation



This map was produced to conform with the National Geospatial Program US Topo Product Standard, 2011. A metadata file associated with this product is draft version 0.6.18



KENTUCKY