
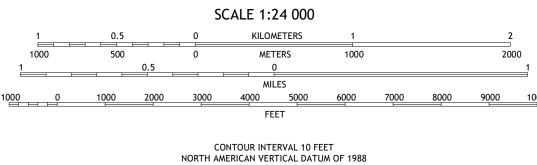


This map is not a legal document. Boundaries may be

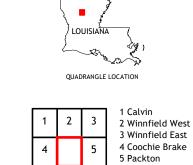
entering private lands.



Grid Zone Designation

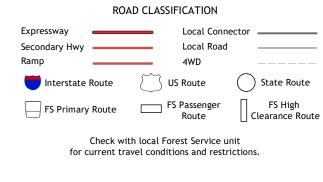


This map was produced to conform with the National Geospatial Program US Topo Product Standard.



ADJOINING QUADRANGLES

6 Verda 7 Savage Creek 8 Williana



ATLANTA, LA

2024