


entering private lands.

Hydrography.....

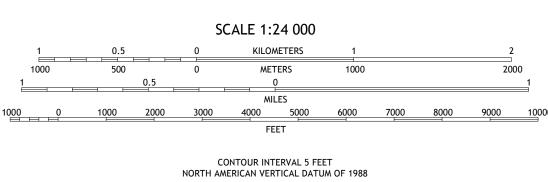
Imagery.... Roads..... Names.....

Boundaries...

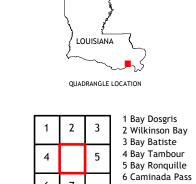
Wetlands...



Grid Zone Designation 16R



This map was produced to conform with the National Geospatial Program US Topo Product Standard, 2011. A metadata file associated with this product is draft version 0.6.18



ADJOINING QUADRANGLES

7 Grand Isle

