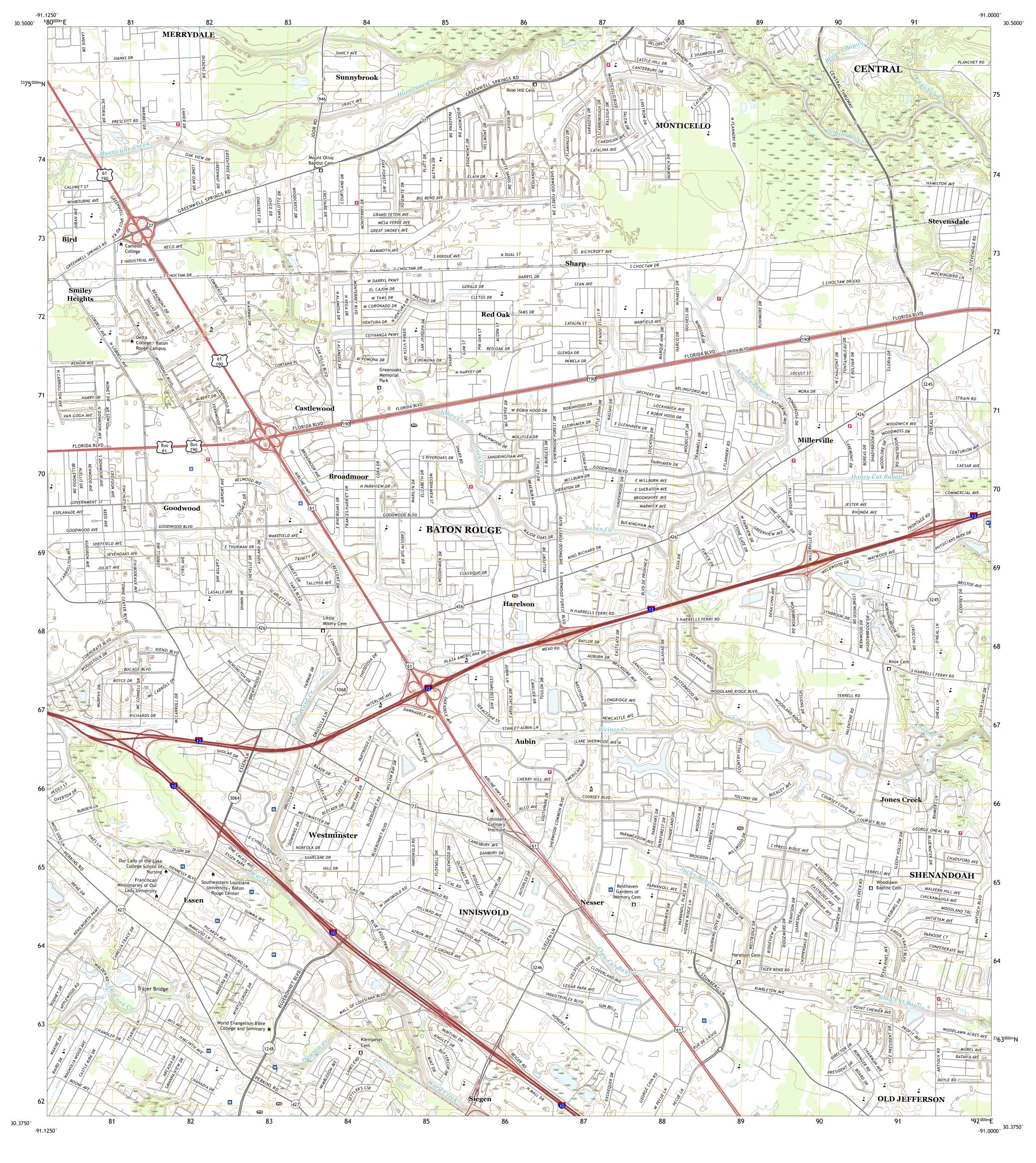

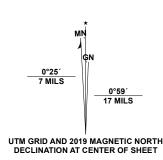
7.5-MINUTE SERIES



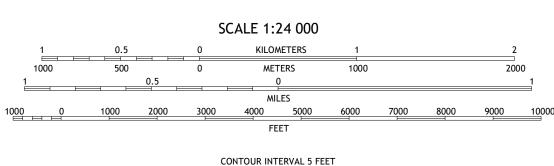






U.S. National Grid

Grid Zone Designal 15R



NORTH AMERICAN VERTICAL DATUM OF 1988

This map was produced to conform with the

National Geospatial Program US Topo Product Standard, 2011.

A metadata file associated with this product is draft version 0.6.18



ADJOINING QUADRANGLES

4 Baton Rouge West

5 Denham Springs

6 Plaquemine 7 Saint Gabriel

8 Prairieville

