
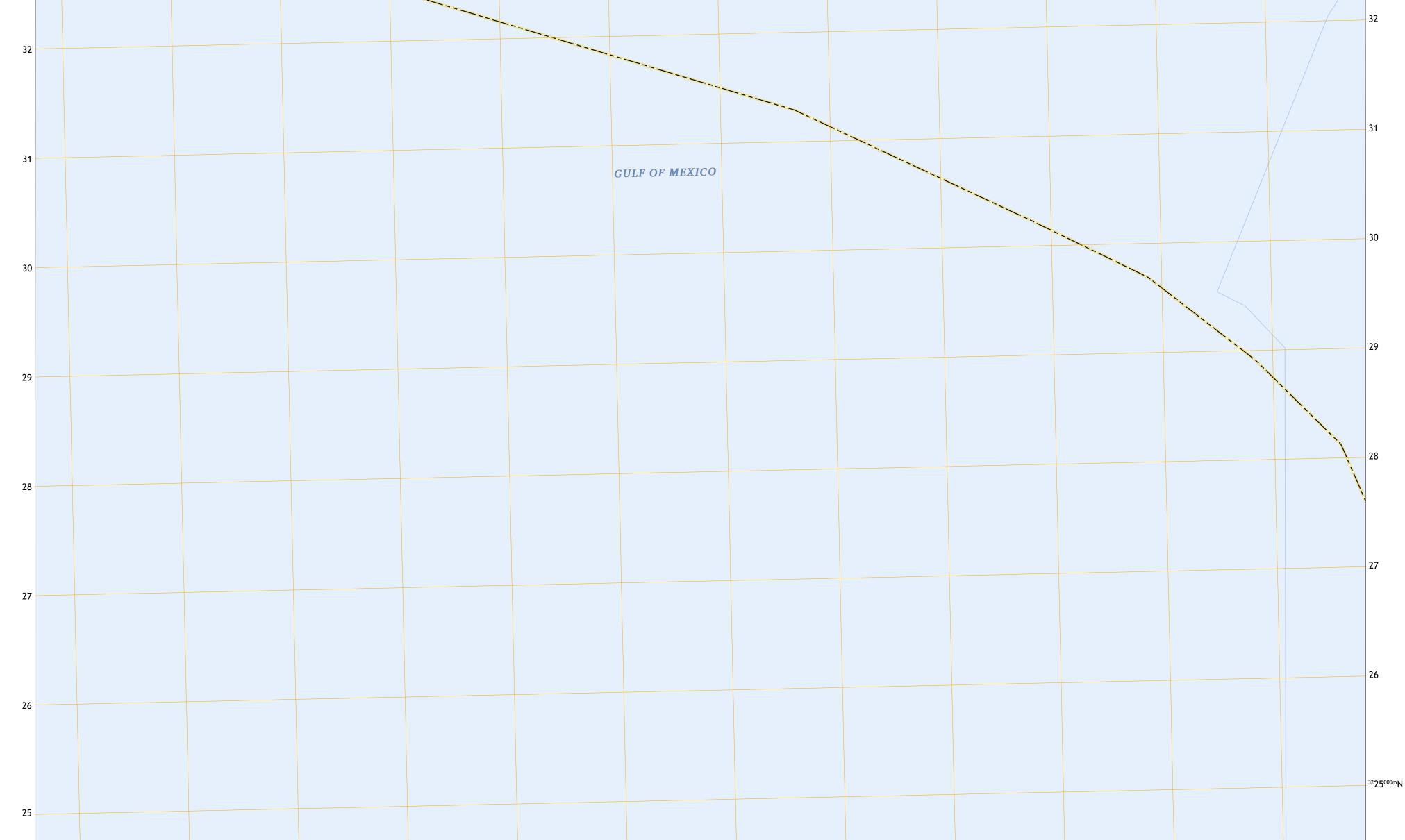
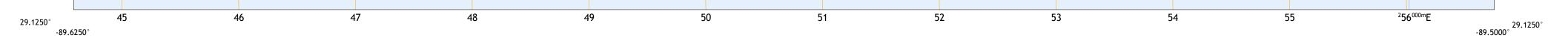
U.S. DEPARTMENT OF THE INTERIOR U.S. GEOLOGICAL SURVEY Science for a changing world The National Map US Topo

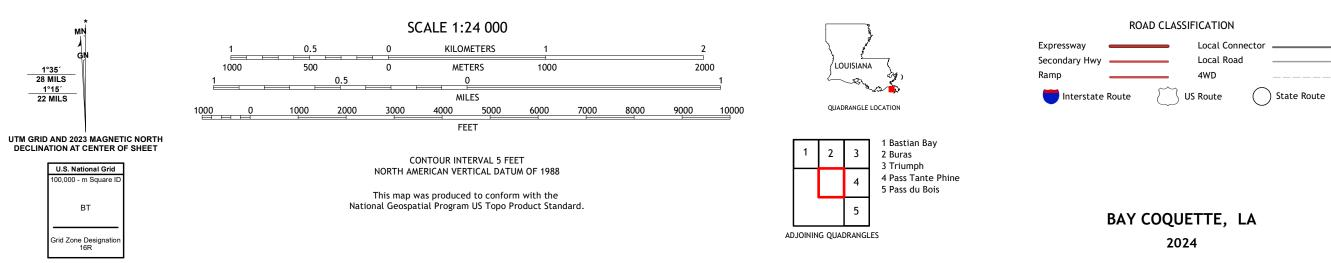






**Produced by the United States Geological Survey** North American Datum of 1983 (NAD83) World Geodetic System of 1984 (WGS84). Projection and 1 000-meter grid:Universal Transverse Mercator, Zone 16R This map is not a legal document. Boundaries may be generalized for this map scale. Private lands within government reservations may not be shown. Obtain permission before entering private lands.

Imagery	NAIP, August 20	)19 - August 2019
Roads	U.S. Census Bureau,	Not Available
Names		GNIS, 1980
HydrographyNat	ional Hydrography Datas	et, 2011 - 2018
Contours		
BoundariesMultiple sources;	see metadata file	2021 - 2022
WetlandsFWS National	Wetlands Inventory	Not Available



\_\_\_\_

BAY COQUETTE QUADRANGLE LOUISIANA - PLAQUEMINES PARISH

7.5-MINUTE SERIES