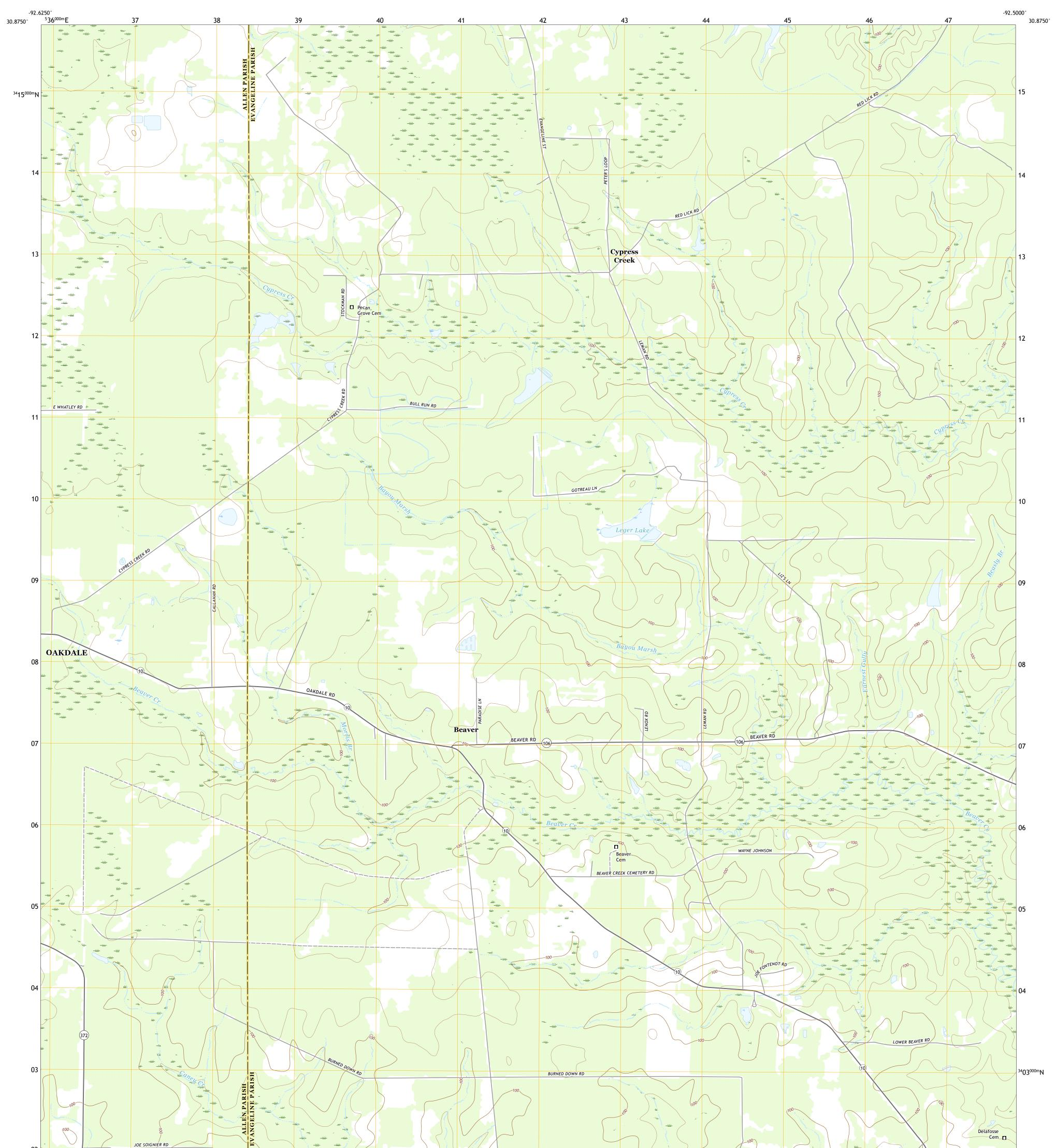



## U.S. DEPARTMENT OF THE INTERIOR U.S. GEOLOGICAL SURVEY



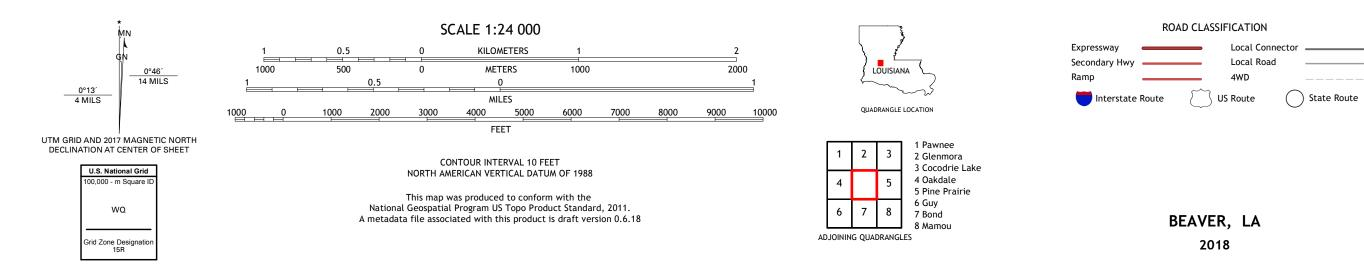
BEAVER QUADRANGLE LOUISIANA 7.5-MINUTE SERIES





Produced by the United States Geological Survey North American Datum of 1983 (NAD83) World Geodetic System of 1984 (WGS84). Projection and 1 000-meter grid:Universal Transverse Mercator, Zone 15R This map is not a legal document. Boundaries may be generalized for this map scale. Private lands within government reservations may not be shown. Obtain permission before entering private lands.

Imagery......NAIP, August 2015 - October 2015 Roads......U.S. Census Bureau, 2017 Names......GNIS, 1980 - 2016 Hydrography......GNIS, 1980 - 2018 Contours.....National Hydrography Dataset, 2002 - 2018 Contours.....National Elevation Dataset, 2008 Boundaries.....Multiple sources; see metadata file 2014 - 2016 Public Land Survey System......BLM, 2015 Wetlands......BLM, 2015



## NSN. 7643016368717 NGA REF NO. US GS X 24 K 2912

\_\_\_\_