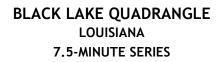
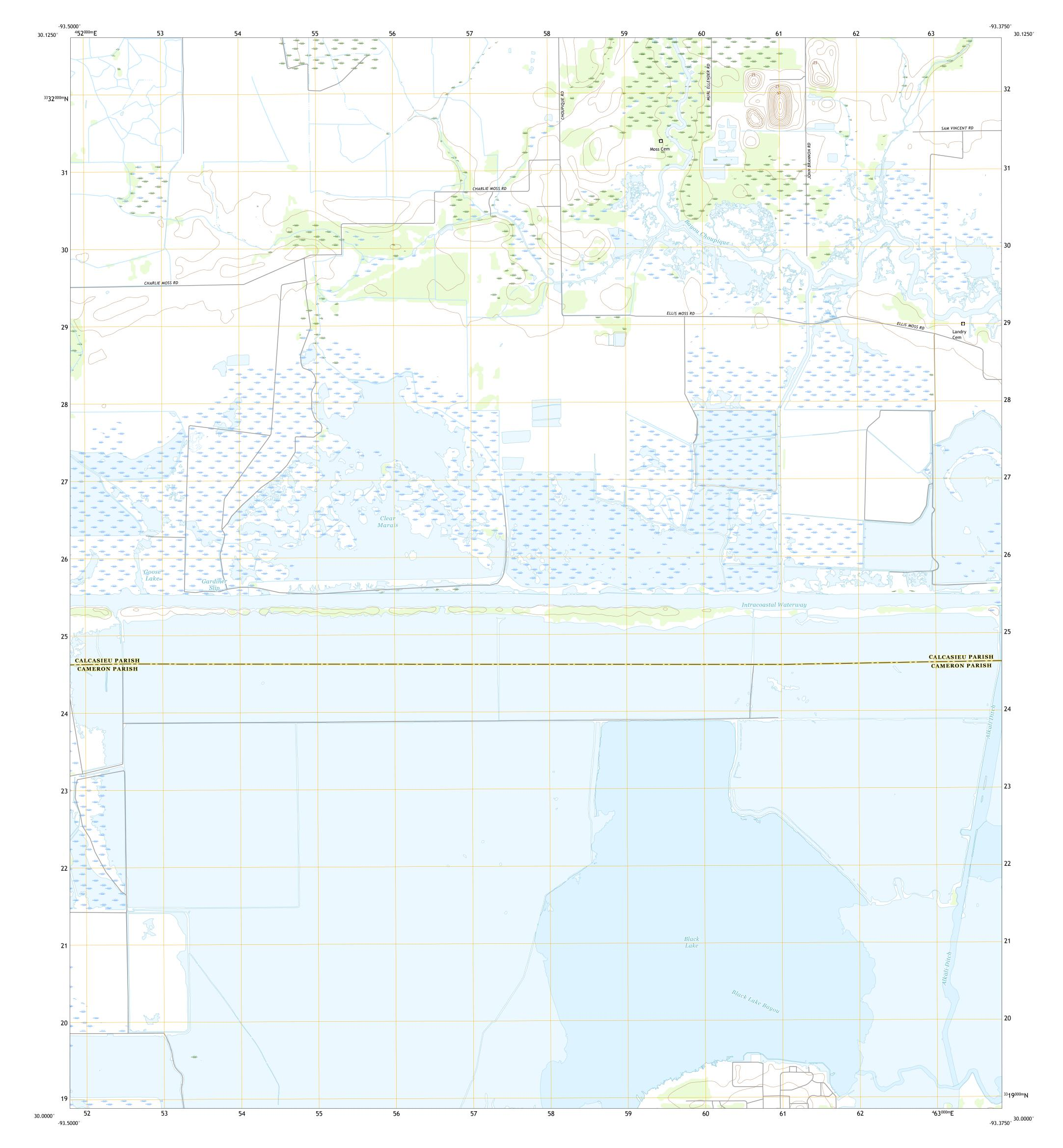


U.S. DEPARTMENT OF THE INTERIOR U.S. GEOLOGICAL SURVEY







Produced by the United States Geological Survey North American Datum of 1983 (NAD83) World Geodetic System of 1984 (WGS84). Projection and 1 000-meter grid:Universal Transverse Mercator, Zone 15R This map is not a legal document. Boundaries may be generalized for this map scale. Private lands within government reservations may not be shown. Obtain permission before entering private lands.

 Imagery......NAIP, August 2015 - October 2015

 Roads......U.S.
 Bureau, 2017

 Names......GNIS, 1980 - 2018

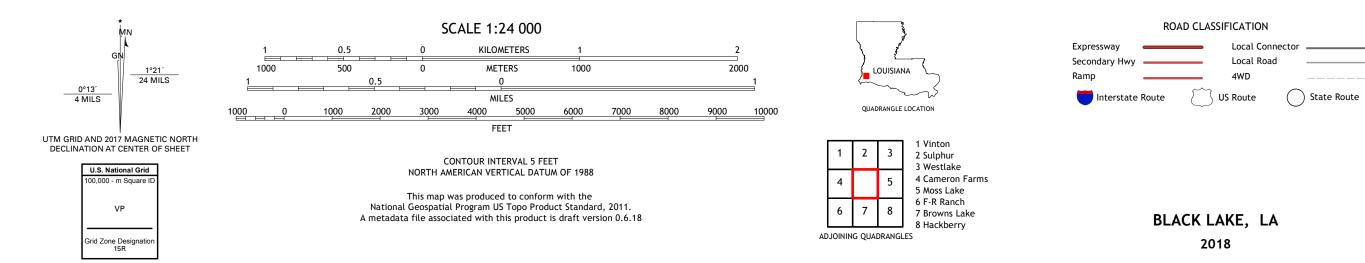
 Hydrography.....National Hydrography Dataset, 2006 - 2017

 Contours.....National Elevation Dataset, 2008

 Boundaries.....Multiple sources; see metadata file 2014 - 2016

 Public Land Survey System......BLM, 2015

 Wetlands.....FWS National Wetlands Inventory 1988



NSN. 7 6 4 3 0 1 6 3 6 8 7 3 4 NGA REF NO. US GSX24 K 4 1 3 8