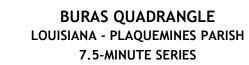
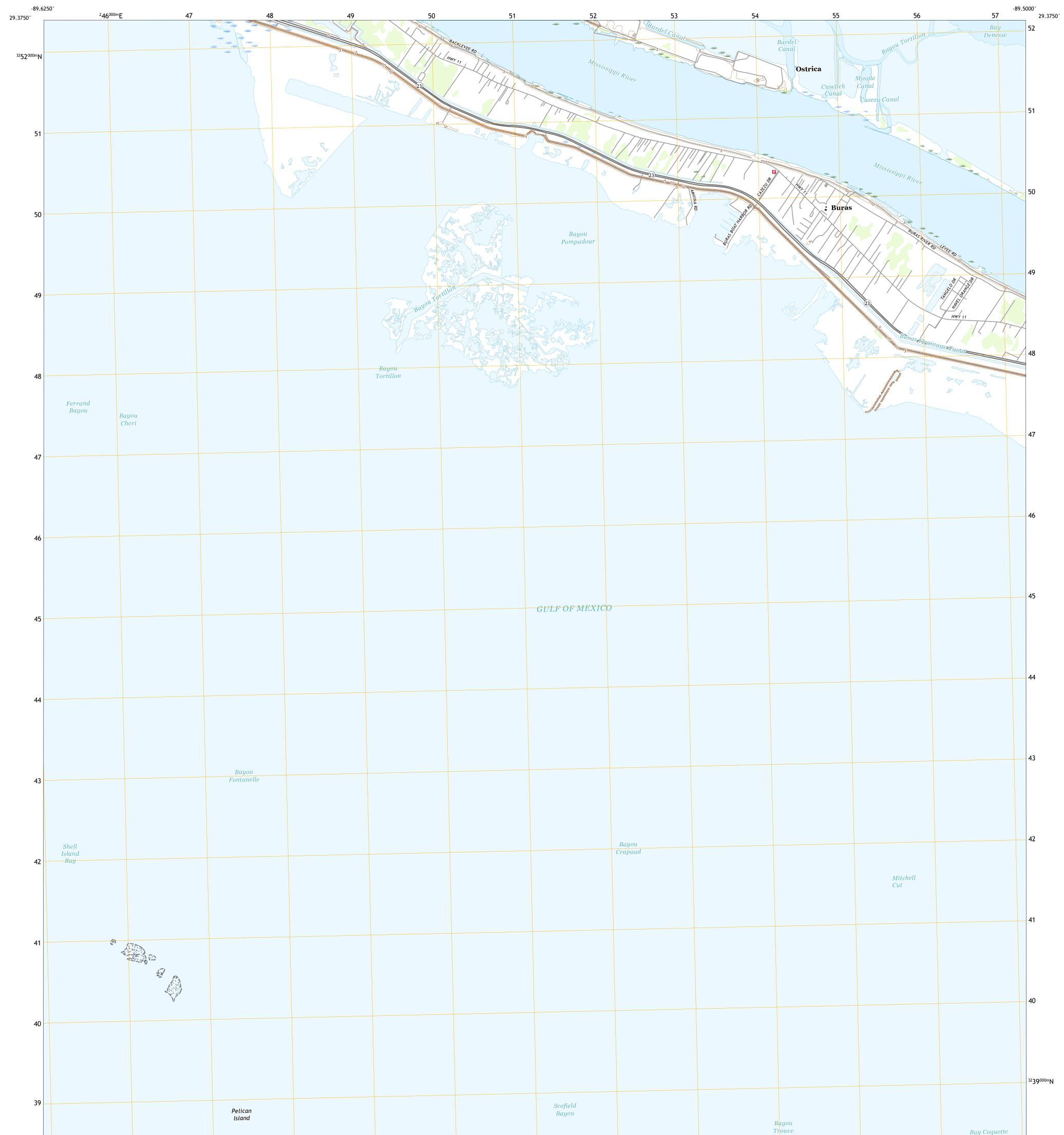


U.S. DEPARTMENT OF THE INTERIOR U.S. GEOLOGICAL SURVEY

Science for a changing world








Produced by the United States Geological Survey North American Datum of 1983 (NAD83) World Geodetic System of 1984 (WGS84). Projection and 1 000-meter grid:Universal Transverse Mercator, Zone 16R This map is not a legal document. Boundaries may be generalized for this map scale. Private lands within government reservations may not be shown. Obtain permission before entering private lands.

Imagery......NAIP, May 2015 - October 2015 Roads......ORIS, 1980 - 2017 Names......GNIS, 1980 - 2017 Hydrography......Call Hydrography Dataset, 2011 - 2018 Contours.....National Hydrography Dataset, 2014 - 2018 Boundaries.....Multiple sources; see metadata file 2014 - 2016 Public Land Survey System......BLM, 2015 Wetlands......BLWS National Wetlands Inventory 1987 - 1989



NSN. 7643016368767 NGA REF NO. US GS X 24 K 6 2 1 3

State Route