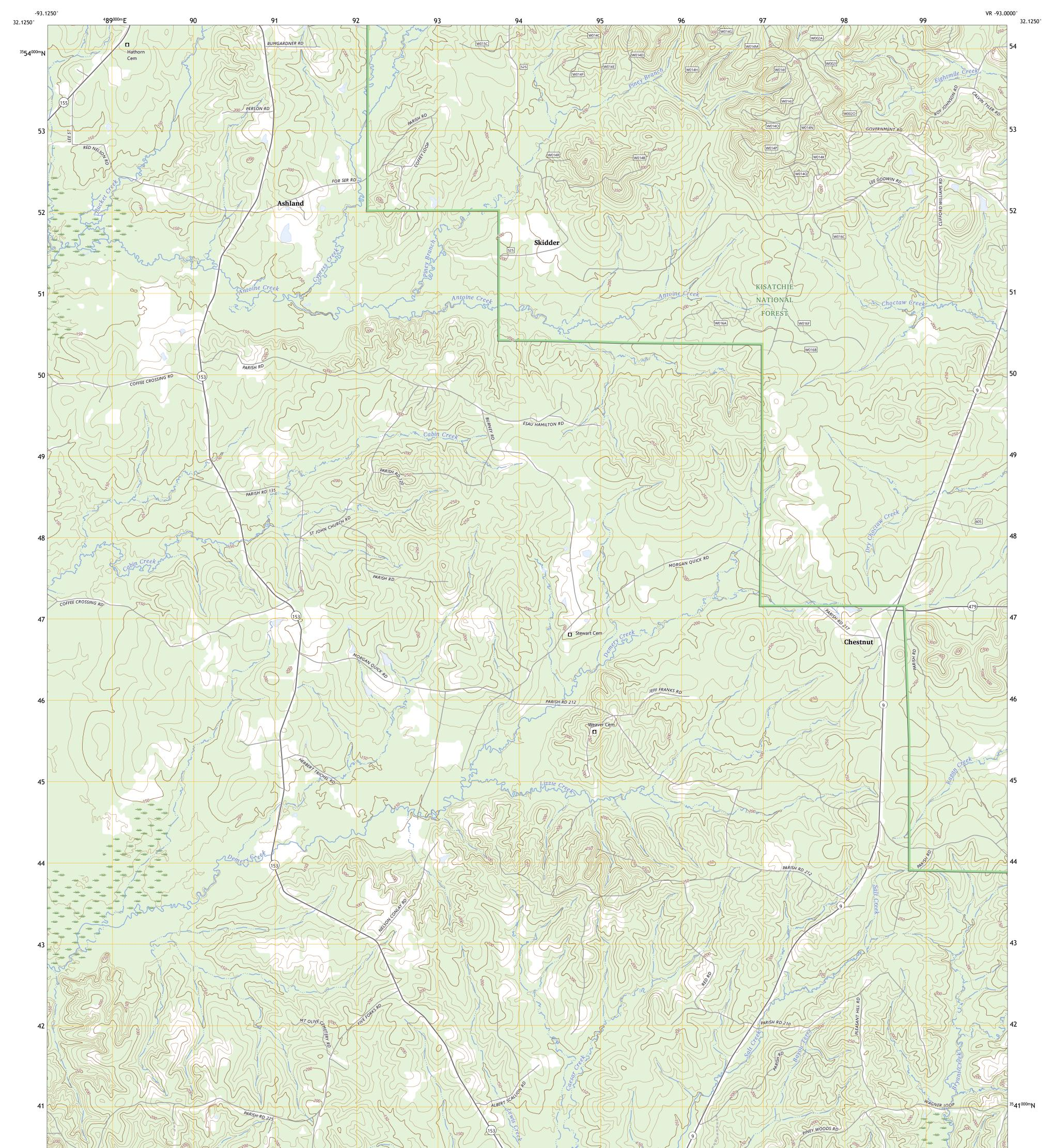


The National Map US Topo

UTSIST STRUCT

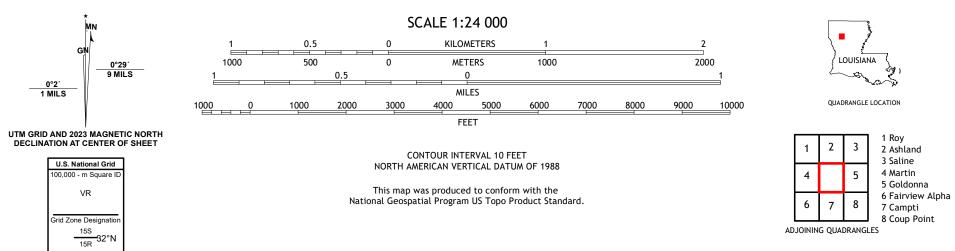
CHESTNUT QUADRANGLE LOUISIANA - NATCHITOCHES PARISH 7.5-MINUTE SERIES

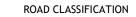




Produced by the United States Geological Survey North American Datum of 1983 (NAD83) World Geodetic System of 1984 (WGS84). Projection and 1 000-meter grid:Universal Transverse Mercator, Zone 15S\15R This map is not a legal document. Boundaries may be generalized for this map scale. Private lands within government reservations may not be shown. Obtain permission before entering private lands.

Imagery......NAIP, September 2019 - September 2019 Roads......U.S. Census Bureau, 2015 - 2017 Roads within US Forest Service Lands.......FSTopo Data with limited Forest Service updates, 2017 Names......GNIS, 1980 - 2023 Hydrography.....National Hydrography Dataset, 2002 - 2017 Contours.....Multiple sources; see metadata file 2017 - 2022 Public Land Survey System......BLM, 2019 Wetlands.....BLM, 2019





Expressway Local Connector Secondary Hwy Local Road Ramp 4WD US Route 🛑 Interstate Route State Route FS Passenger FS High Clearance Route FS Primary Route Route

Check with local Forest Service unit for current travel conditions and restrictions.

1 Roy 2 Ashland

3 Saline

4 Martin 5 Goldonna

CHESTNUT, LA

2024