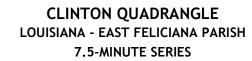
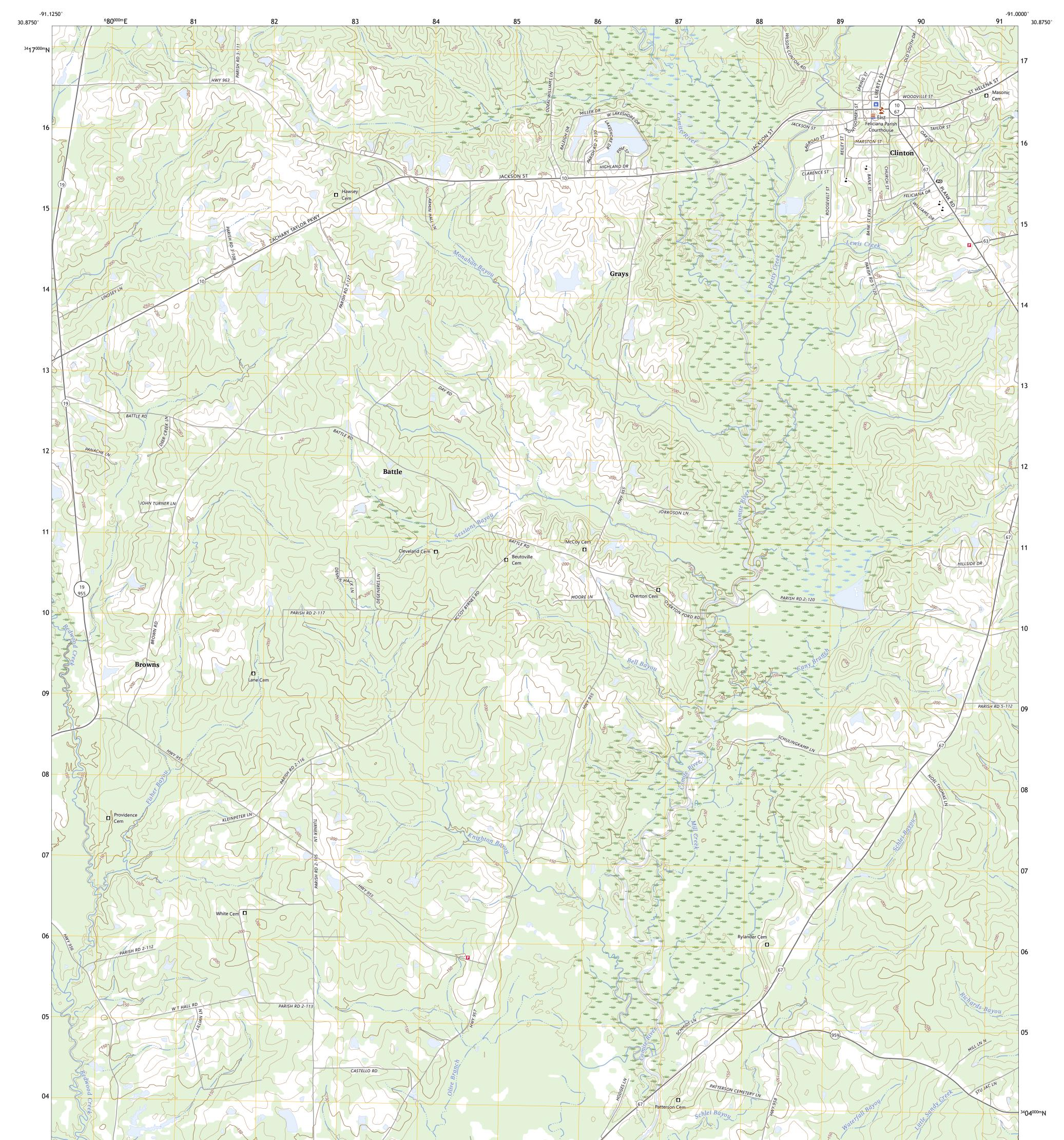


U.S. DEPARTMENT OF THE INTERIOR U.S. GEOLOGICAL SURVEY



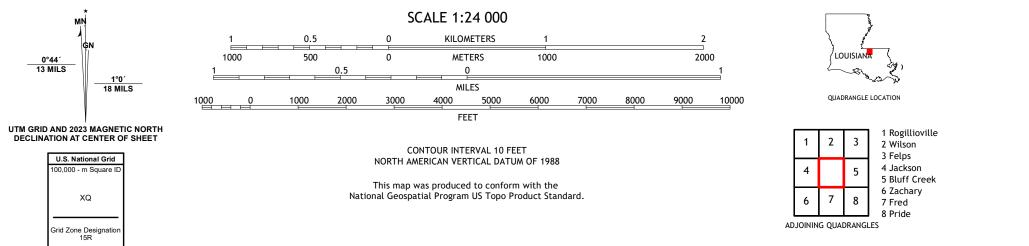






Produced by the United States Geological Survey North American Datum of 1983 (NAD83) World Geodetic System of 1984 (WGS84). Projection and 1 000-meter grid:Universal Transverse Mercator, Zone 15R This map is not a legal document. Boundaries may be generalized for this map scale. Private lands within government reservations may not be shown. Obtain permission before entering private lands.

Imagery......NAIP, July 2019 - July 2019 Roads......ORIS, 1980 - 2023 Hydrography......National Hydrography Dataset, 2004 - 2022 Contours.....Multiple sources; see metadata file 2021 - 2022 Public Land Survey System......BLM, 2019 Wetlands.....BLM, 2019





CLINTON, LA

2024

