


31.5000°

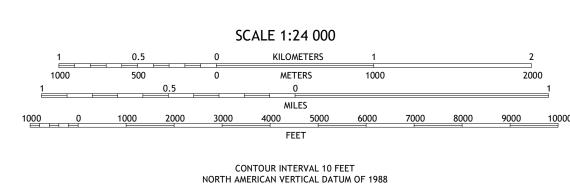
-93.0000°



WQ

Grid Zone Designation

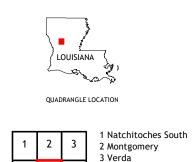
03



This map was produced to conform with the National Geospatial Program US Topo Product Standard.

05

07

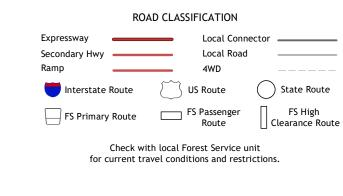


ADJOINING QUADRANGLES

4 Flora 5 Aloha

8 Lena

6 Bayou Livrogne 7 Gorum



⁵11^{000m}E

-92.8750° 31.5000°

CLOUTIERVILLE, LA