
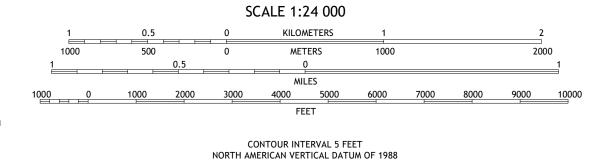


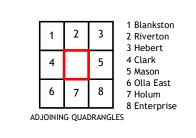
Produced by the United States Geological Survey



15S 15R 32°N



This map was produced to conform with the National Geospatial Program US Topo Product Standard.



QUADRANGLE LOCATION