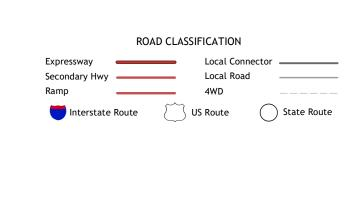

-91.5000° 32.1250° CURTIS TEMPLE RD $^{35}55^{000m}N$ 54 53 State Place Cem Como 52 Lorelein Long Bayou 51 East Johnson CHICAGO MILL DR 50 LakeJohnson Lake Moon Lake 49 Griffin Board Tree Lake Big Cow Lake 641000mE 30 -91.5000° 32.0000° 32.0000° -91.6250°




U.S. DEPARTMENT OF THE INTERIOR U.S. GEOLOGICAL SURVEY



Grid Zone Designa

15S 32°N



This map was produced to conform with the National Geospatial Program US Topo Product Standard, 2011. A metadata file associated with this product is draft version 0.6.18

