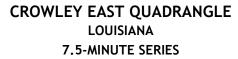
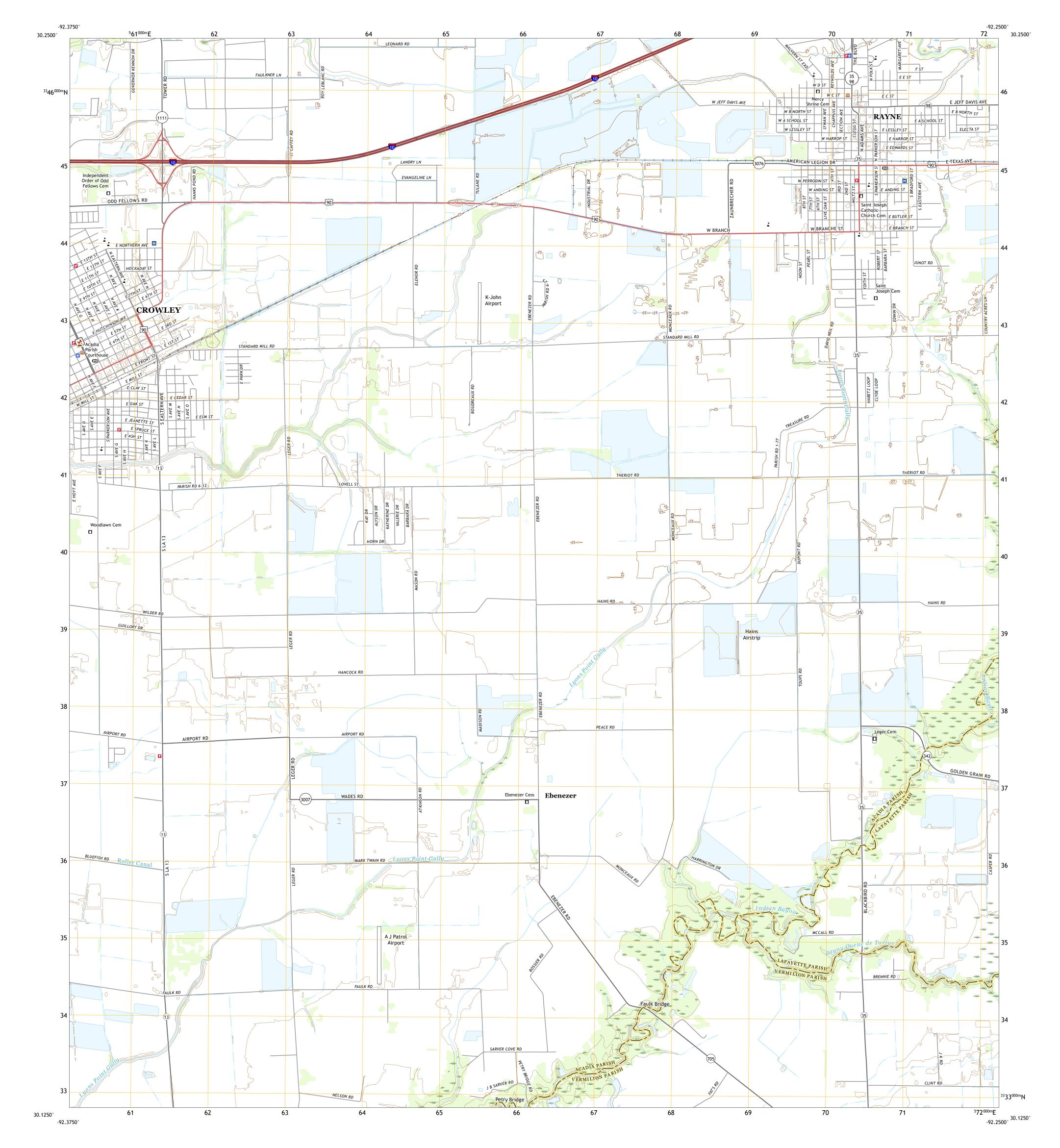


U.S. DEPARTMENT OF THE INTERIOR U.S. GEOLOGICAL SURVEY

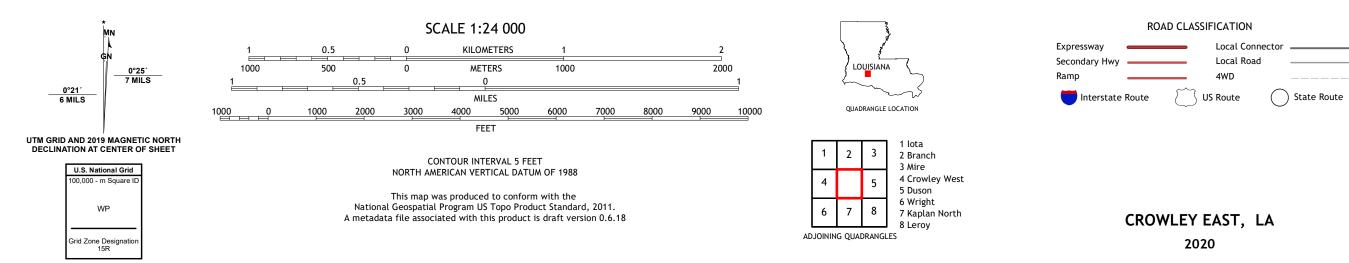






Produced by the United States Geological Survey North American Datum of 1983 (NAD83) World Geodetic System of 1984 (WGS84). Projection and 1 000-meter grid:Universal Transverse Mercator, Zone 15R This map is not a legal document. Boundaries may be generalized for this map scale. Private lands within government reservations may not be shown. Obtain permission before entering private lands.

Imagery....NAIP,July2019Roads.U.S.CensusBureau,2017Names....GNIS, 1980 - 2020Hydrography.NationalHydrographyDataset,1899 - 2019Contours....NationalElevationDataset,2020Boundaries....Multiplesources;seemetadatafile2018 - 2019PublicLandSurveySystem....BLM,2019Wetlands....FWSNationalWetlandsInventory1988



NSN. 7643016368845 NGA REF NO. USGSX24K10880