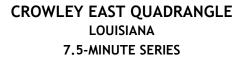
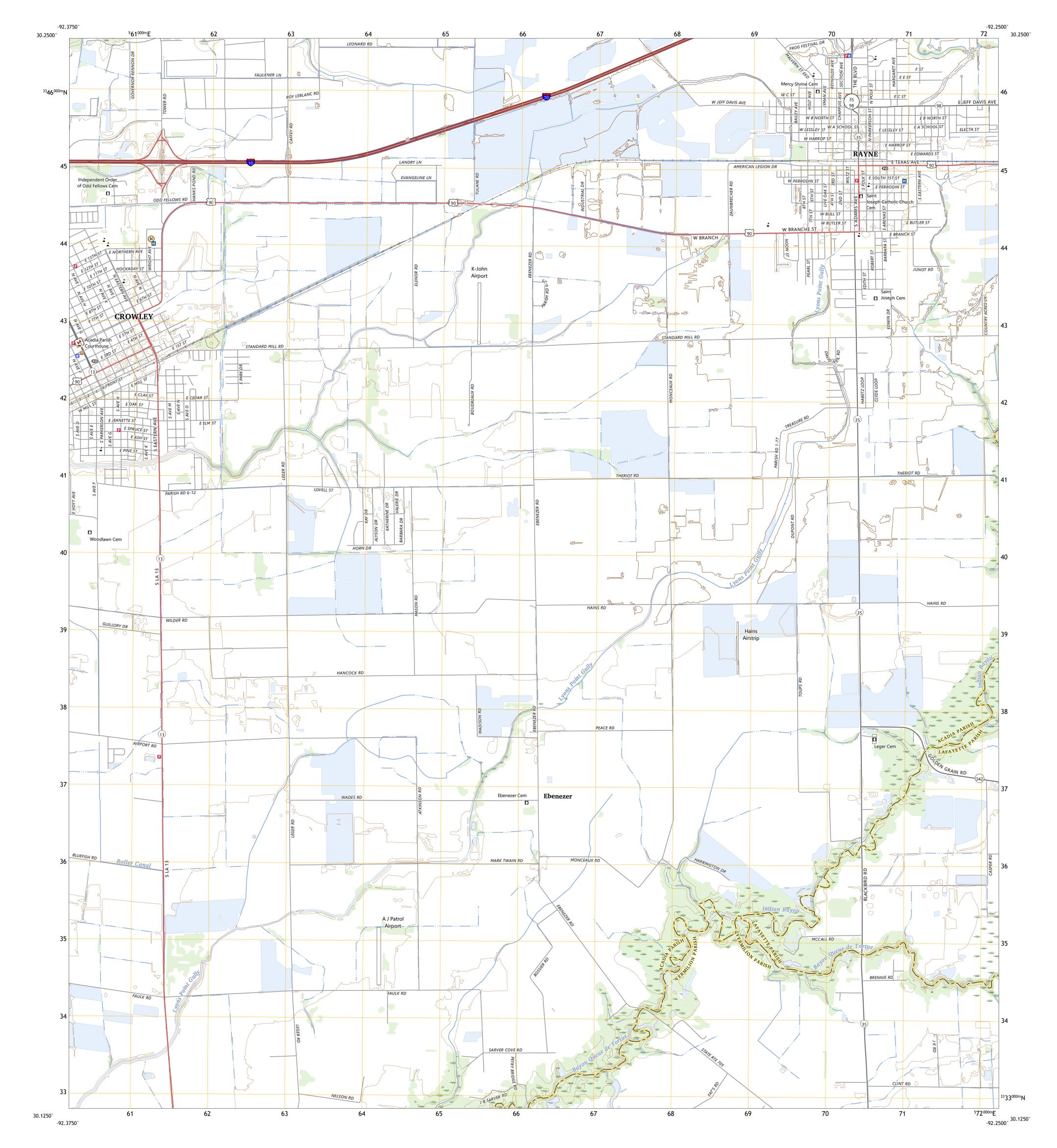


## U.S. DEPARTMENT OF THE INTERIOR U.S. GEOLOGICAL SURVEY

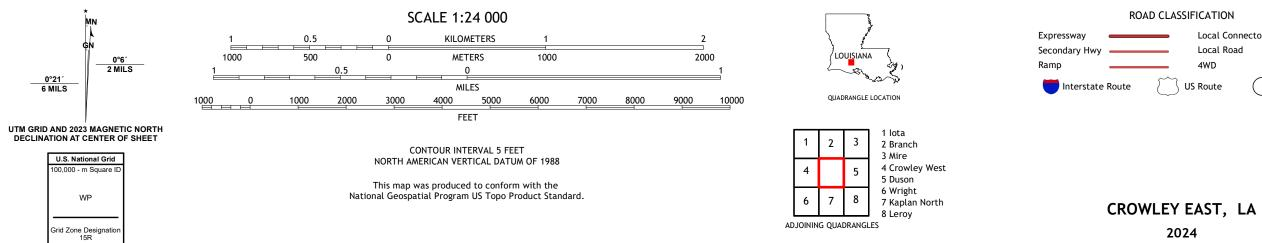






Produced by the United States Geological Survey North American Datum of 1983 (NAD83) World Geodetic System of 1984 (WGS84). Projection and 1 000-meter grid: Universal Transverse Mercator, Zone 15R This map is not a legal document. Boundaries may be generalized for this map scale. Private lands within government reservations may not be shown. Obtain permission before entering private lands.

......NAIP, July 2019 - July 2019 U.S. Census Bureau, 2017 .....GNIS, 1980 - 2023 Imagery.... Roads..... Names.... Hydrography.....National Hydrography Dataset, 2005 - 2019 Contours.....National Elevation Dataset, 2020 Boundaries.....Multiple sources; see metadata file 2021 - 2022 Public Lond Survey System Public Land Survey System..... Wetlands......FWS Natio .....BLM, 2019 Wetlands National Inventory 1988



ROAD CLASSIFICATION Local Connector Local Road 4WD US Route State Route

