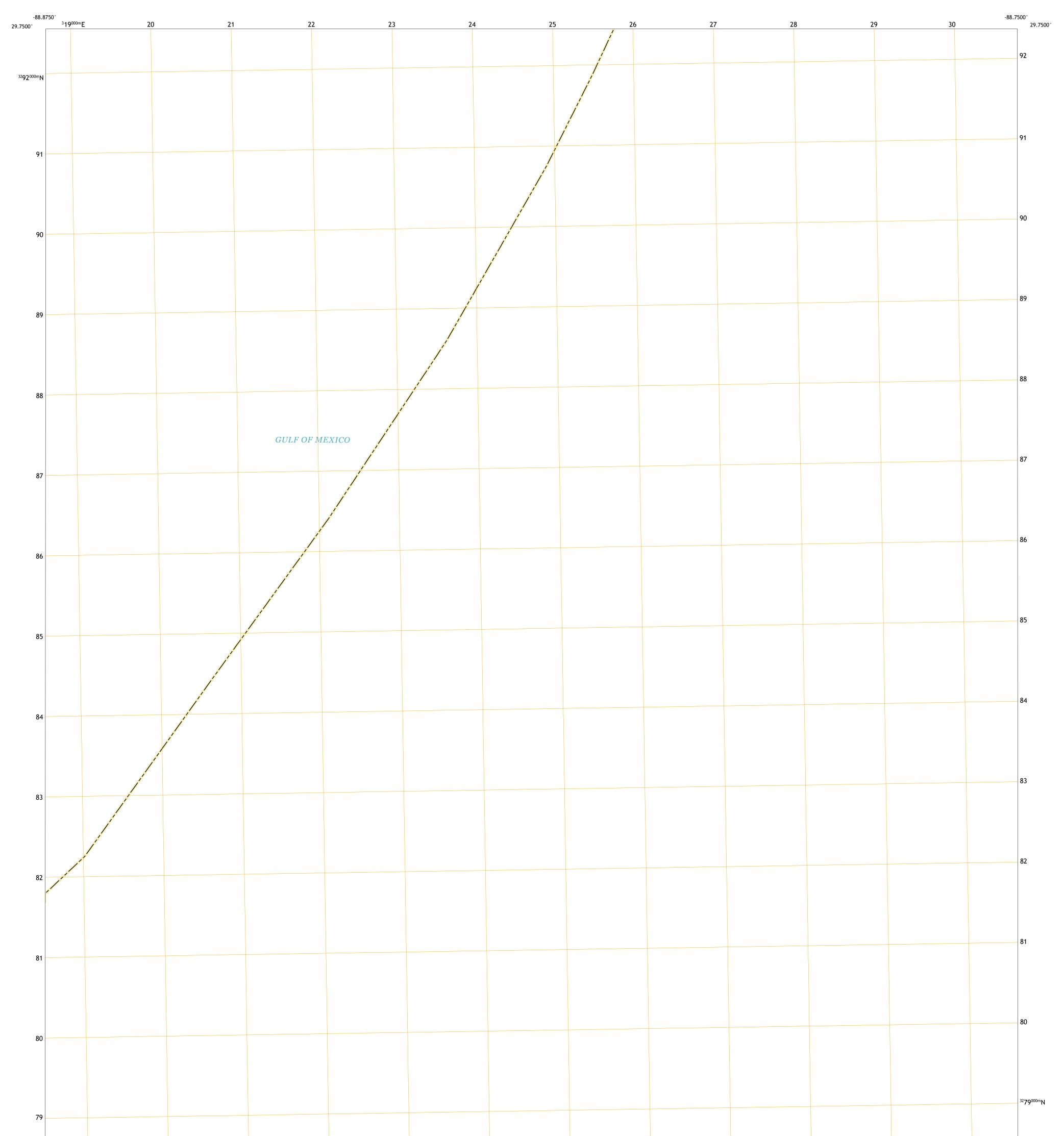



U.S. DEPARTMENT OF THE INTERIOR U.S. GEOLOGICAL SURVEY



CURLEW ISLANDS OE E QUADRANGLE LOUISIANA - SAINT BERNARD PARISH 7.5-MINUTE SERIES

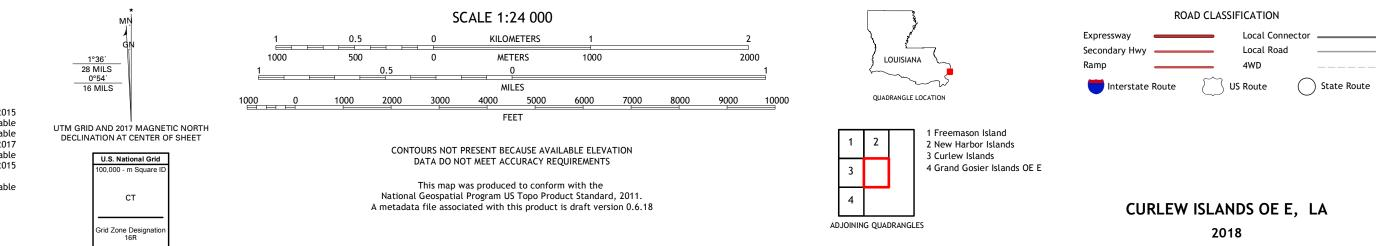




Produced by the United States Geological Survey North American Datum of 1983 (NAD83) World Geodetic System of 1984 (WGS84). Projection and 1 000-meter grid:Universal Transverse Mercator, Zone 16R This map is not a legal document. Boundaries may be generalized for this map scale. Private lands within government reservations may not be shown. Obtain permission before entering private lands.

Imagery......NAIP, May 2015 - October 2015

Roads......Naiper Martine Martine



NSN. 7643016368850 NGA REF NO. USGSX24K76367