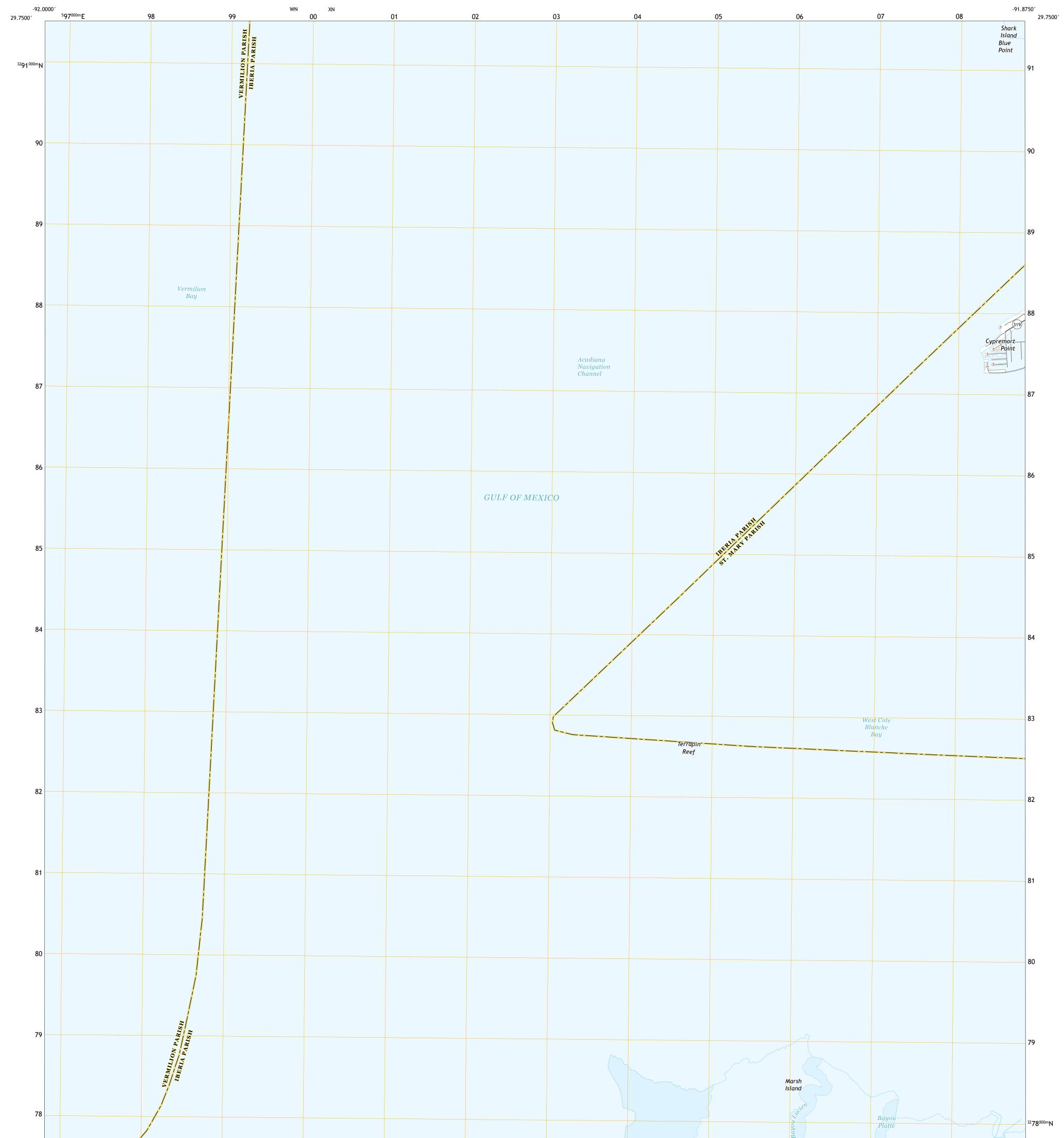

Science for a changing world




CYPREMORT POINT QUADRANGLE LOUISIANA 7.5-MINUTE SERIES





Produced by the United States Geological Survey North American Datum of 1983 (NAD83) World Geodetic System of 1984 (WGS84). Projection and 1 000-meter grid:Universal Transverse Mercator, Zone 15R This map is not a legal document. Boundaries may be generalized for this map scale. Private lands within government reservations may not be shown. Obtain permission before entering private lands.

Imagery......NAIP, April 2015 - October 2015 Roads......GNIS, 1980 Hydrography......GNIS, 1980 Hydrography.....National Hydrography Dataset, 2013 - 2018 Contours.....National Elevation Dataset, 2012 Boundaries.....Multiple sources; see metadata file 2014 - 2016 Public Land Survey System......BLM, 2015 Wetlands......BLM, 2015



NSN. 7 6 4 3 0 1 6 3 6 8 8 5 5 NGA REF NO. US GSX 2 4 K 1 1 1 4 8