


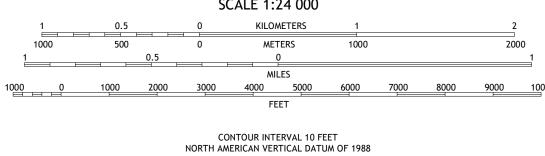
Secondary Hwy -

Interstate Route

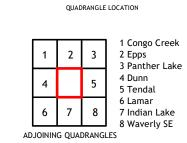
Ramp



Grid Zone Designation



This map was produced to conform with the National Geospatial Program US Topo Product Standard, 2011. A metadata file associated with this product is draft version 0.6.18



Local Road

State Route

4WD

US Route