
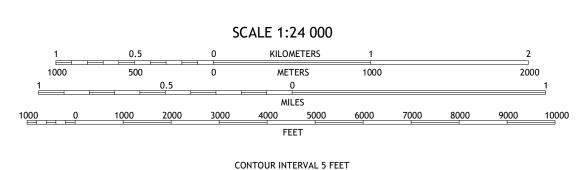


30.1250°

-92.2500°



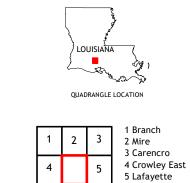
Grid Zone Designati 15R



NORTH AMERICAN VERTICAL DATUM OF 1988

This map was produced to conform with the

National Geospatial Program US Topo Product Standard.



ADJOINING QUADRANGLES

7 8 6 Kaplan 7

6 Kaplan North

8 Milton



⁵84^{000m}E

-92.1250° 30.1250°