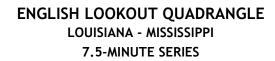
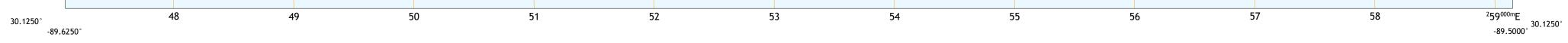


U.S. GEOLOGICAL SURVEY

The National Map US Topo








Produced by the United States Geological Survey North American Datum of 1983 (NAD83) World Geodetic System of 1984 (WGS84). Projection and 1 000-meter grid:Universal Transverse Mercator, Zone 16R This map is not a legal document. Boundaries may be generalized for this map scale. Private lands within government reservations may not be shown. Obtain permission before entering private lands.

Imagery......NAIP, August 2016 - October 2016 Roads......U.S. Census Bureau, 2017 Names......GNIS, 1980 - 2020 Hydrography......GNIS, 1980 - 2020 Contours.....National Hydrography Dataset, 2006 - 2019 Contours.....National Elevation Dataset, 2013 - 2018 Boundaries......Multiple sources; see metadata file 2018 - 2019 Public Land Survey System.......BLM, 2017 - 2019 Wetlands.....FWS National Wetlands Inventory 2005 - 2007



NSN. 7 6 4 3 0 1 6 3 6 8 8 9 7 NGA REF NO. US GS X 2 4 K 1 4 3 9 9