
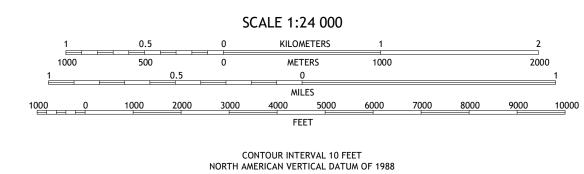
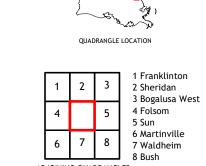


Produced by the United States Geological Survey





This map was produced to conform with the National Geospatial Program US Topo Product Standard.



ADJOINING QUADRANGLES

2024

Secondary Hwy -

Interstate Route

Ramp