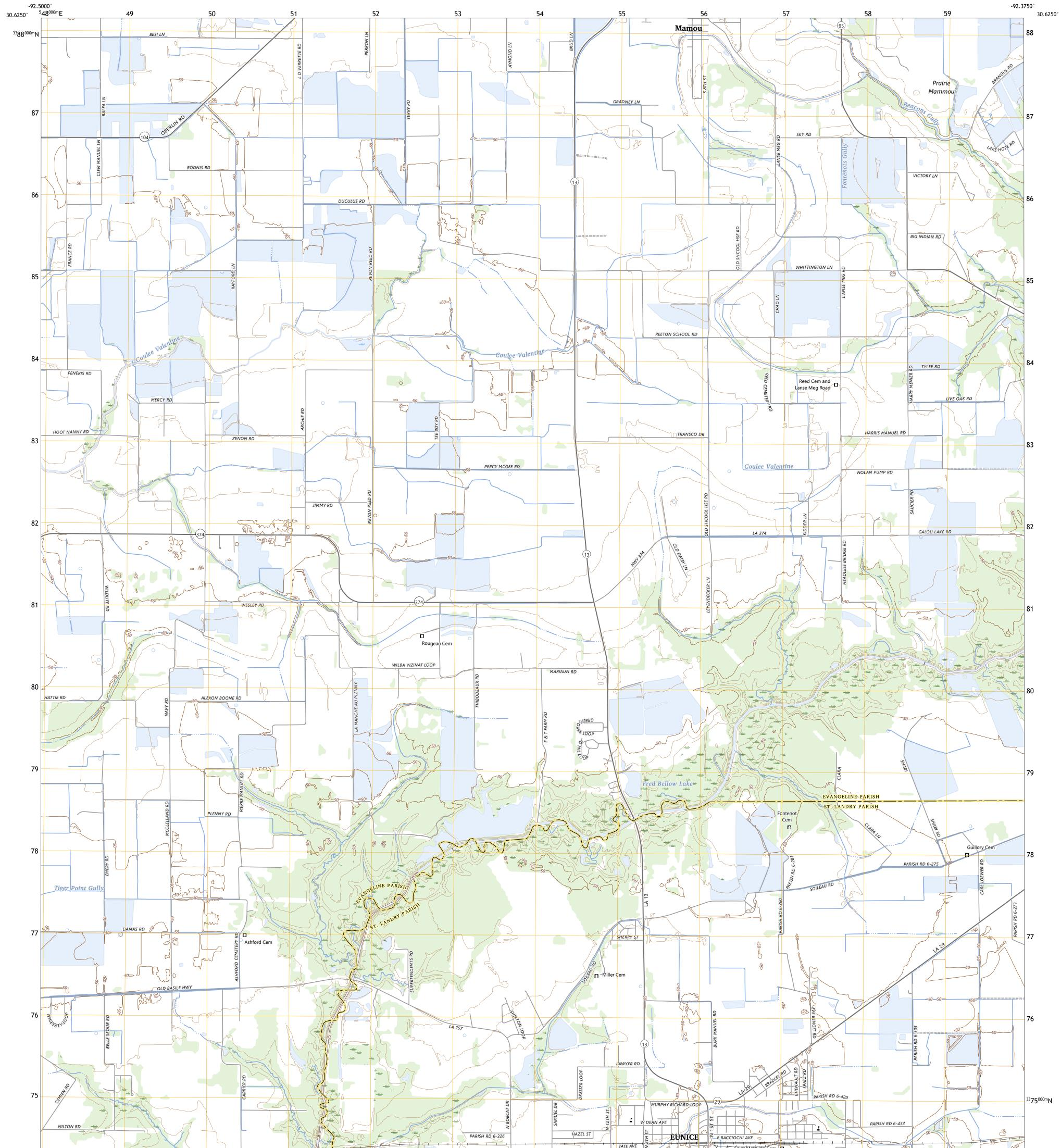



The National Map US Topo

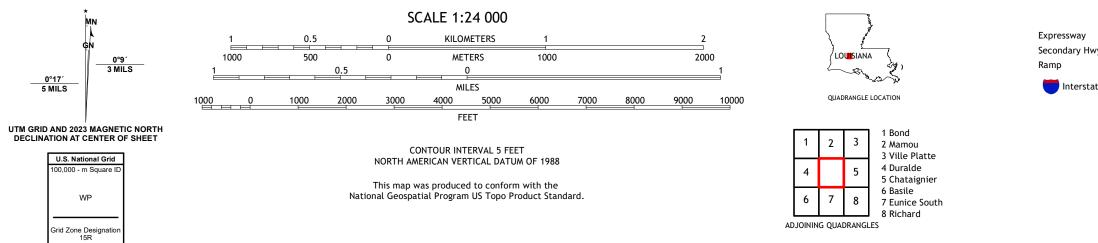






Produced by the United States Geological Survey North American Datum of 1983 (NAD83) World Geodetic System of 1984 (WGS84). Projection and 1 000-meter grid:Universal Transverse Mercator, Zone 15R This map is not a legal document. Boundaries may be generalized for this map scale. Private lands within government reservations may not be shown. Obtain permission before entering private lands.

ImageryNAIP, September 2019 - September 2019RoadsU.S.CensusBureau,2015 -2017NamesGNIS, 1994 -2023HydrographyDataset,2005 -2019ContoursNationalHydrographyDataset,2020BoundariesMultiplesources;seemetadatafile2020 -2022PublicLandSurveySystemBLM,2019WetlandsInventory1981-1988





EUNICE NORTH, LA

2024

