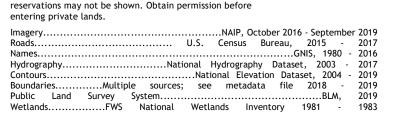





North American Datum of 1983 (NAD83) World Geodetic System of 1984 (WGS84). Projection and 1 000-meter grid:Universal Transverse Mercator, Zone 15R This map is not a legal document. Boundaries may be generalized for this map scale. Private lands within government reservations may not be shown. Obtain permission before entering private lands.

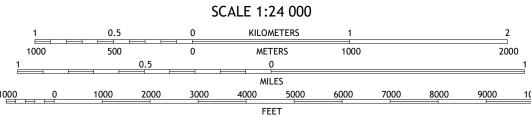
Produced by the United States Geological Survey





VQ

Grid Zone Designation









Secondary Hwy -

Interstate Route

Ramp

Local Road

State Route

4WD

US Route