



The National Map
US Topo



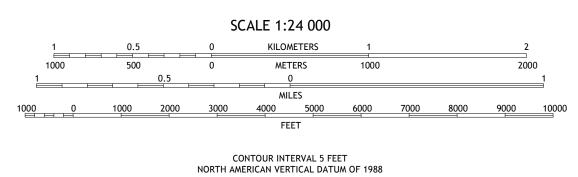
29.7500°

-92.3750°

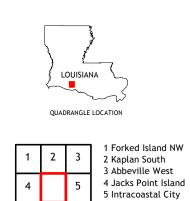


WN

Grid Zone Designation



This map was produced to conform with the National Geospatial Program US Topo Product Standard, 2011. A metadata file associated with this product is draft version 0.6.18



ADJOINING QUADRANGLES

6 Pecan Island 7 Pumpkin Islands 8 Fearman Lake



71

70

<sup>5</sup>72<sup>000m</sup>E

-92.2500° 29.7500°