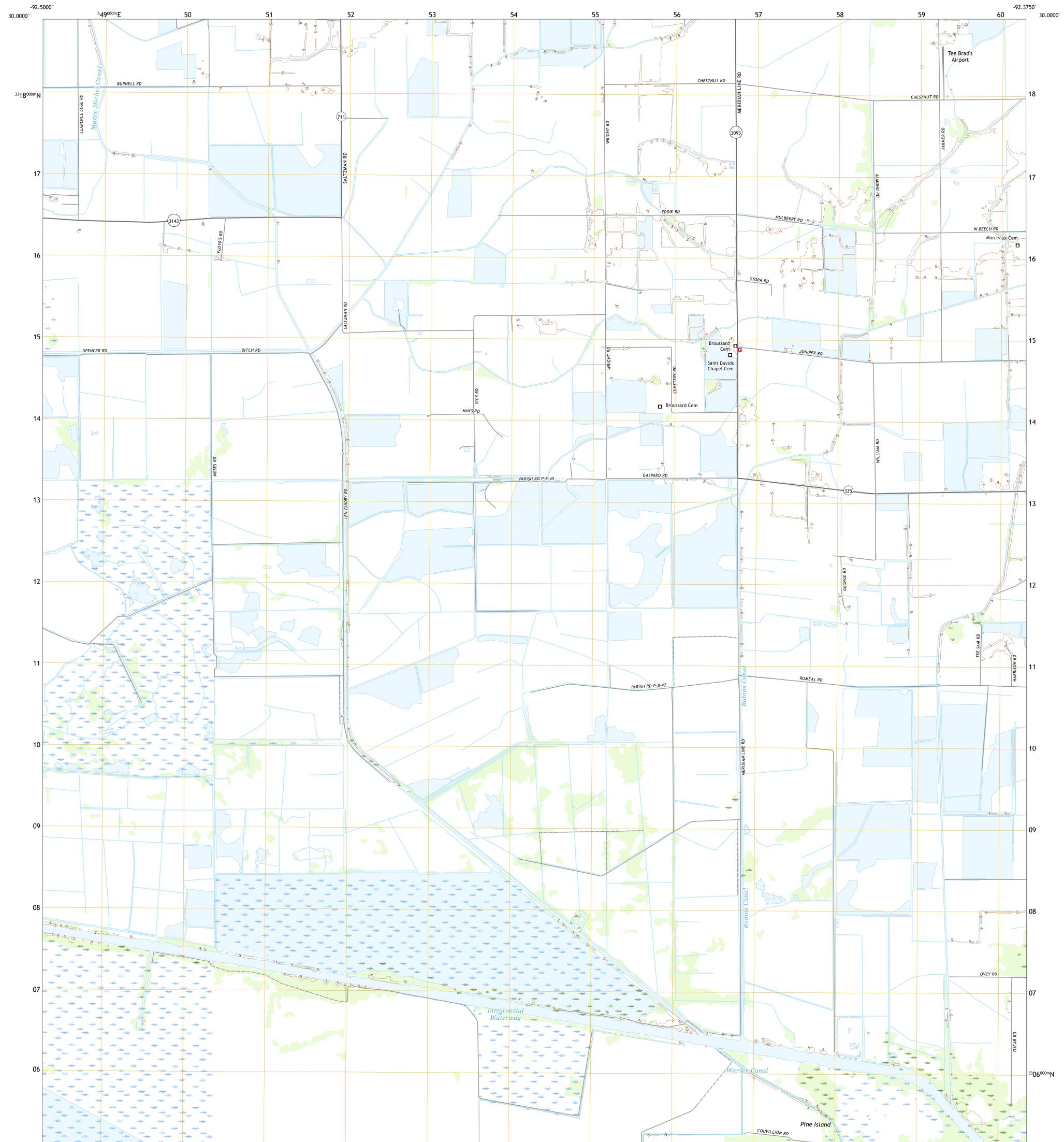





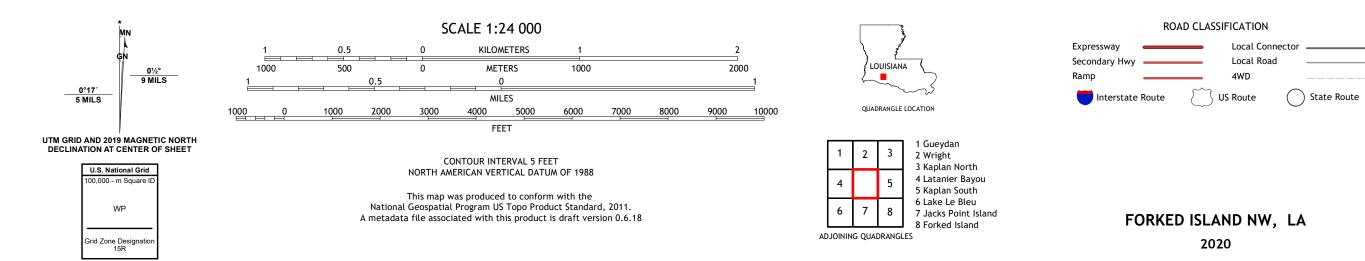
FORKED ISLAND NW QUADRANGLE LOUISIANA - VERMILION PARISH 7.5-MINUTE SERIES





Produced by the United States Geological Survey North American Datum of 1983 (NAD83) World Geodetic System of 1984 (WGS84). Projection and 1 000-meter grid:Universal Transverse Mercator, Zone 15R This map is not a legal document. Boundaries may be generalized for this map scale. Private lands within government reservations may not be shown. Obtain permission before entering private lands.

Imagery......NAIP,July2019Roads......ONIS, 1980 - 2017Names.......GNIS, 1980 - 2019Hydrography......National Hydrography Dataset, 2006 - 2019Contours.....National Hydrography Dataset, 2020Boundaries.....Multiple sources; see metadata file 2018 - 2019Public Land Survey System......BLM, 2019Wetlands......FWS National Wetlands Inventory 1988



NSN. 7 6 4 3 0 1 6 3 6 8 9 3 1 NGA REF NO. USGSX24 K 1 5 8 1 8