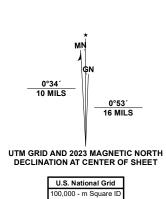
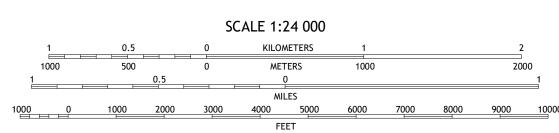


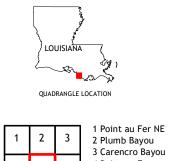
Produced by the United States Geological Survey North American Datum of 1983 (NAD83) World Geodetic System of 1984 (WGS84). Projection and 1 000-meter grid:Universal Transverse Mercator, Zone 15R This map is not a legal document. Boundaries may be generalized for this map scale. Private lands within government reservations may not be shown. Obtain permission before entering private lands. Imagery..... Roads..... Names..... National Hydrography Dataset, 2012 - 2023
Contours......National Elevation Dataset, Not Available
Boundaries......Multiple sources; see metadata file 2021 - 2022
Public Land Survey System.......BLM, 2019
Wetlands.....FWS National Wetlands Inventory Not Available



Grid Zone Designation







ADJOINING QUADRANGLES

4 Point au Fer

5 Lost Lake
6 Point au Fer OE S
7 8 7 Oyster Bayou
8 East Bay Junop

