
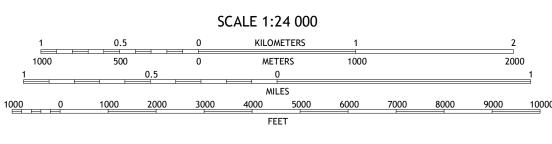


..FWS National Wetlands Inventory Not Available

Wetlands....



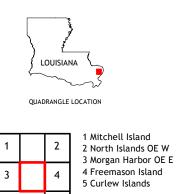
³00 BU CU



FEET

CONTOURS NOT PRESENT BECAUSE AVAILABLE ELEVATION
DATA DO NOT MEET ACCURACY REQUIREMENTS

This map was produced to conform with the
National Geospatial Program US Topo Product Standard, 2011.
A metadata file associated with this product is draft version 0.6.18



ADJOINING QUADRANGLES



FREEMASON ISLAND OE W, LA 2018