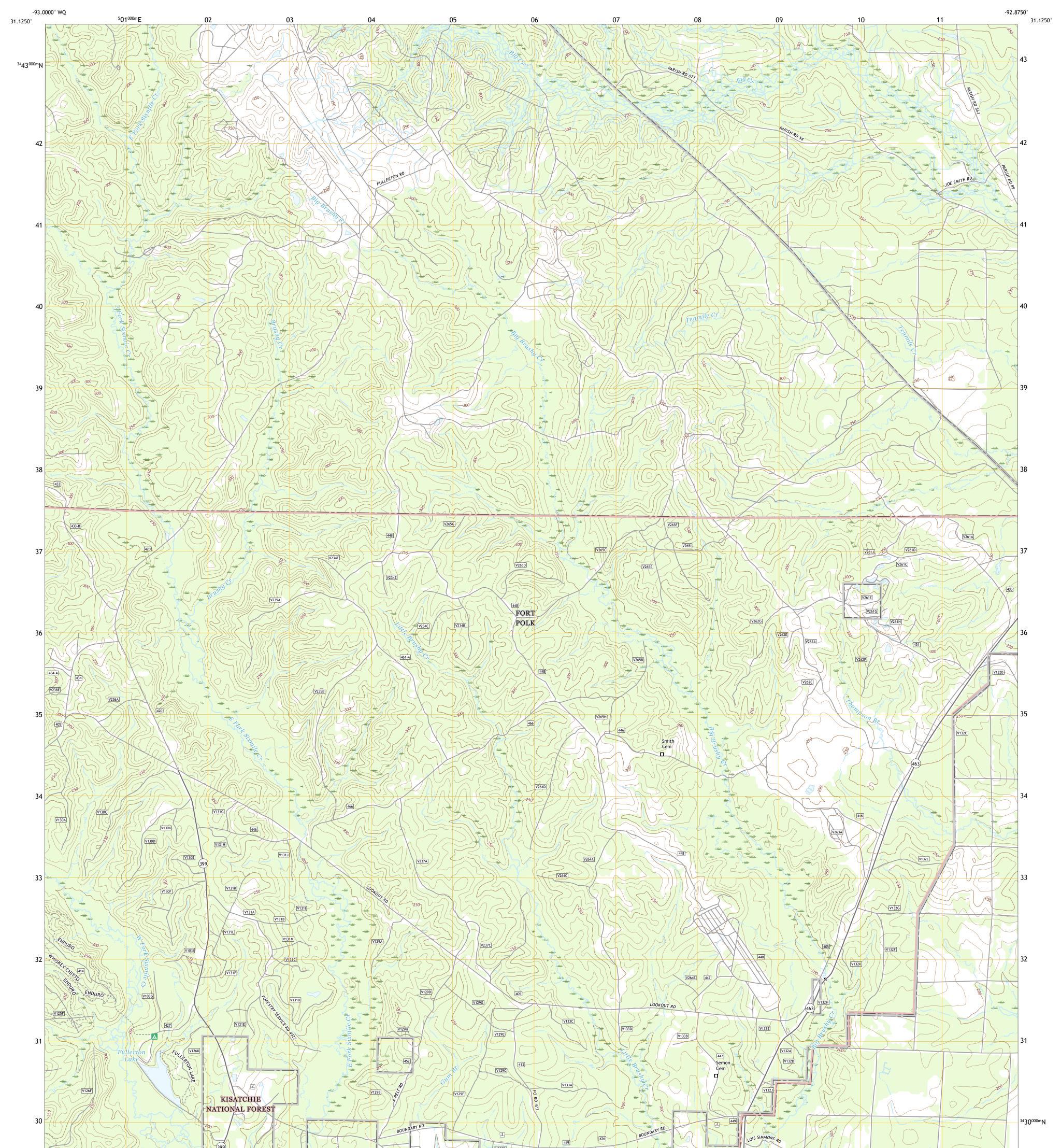



U.S. DEPARTMENT OF THE INTERIOR U.S. GEOLOGICAL SURVEY



ULSI SINCE

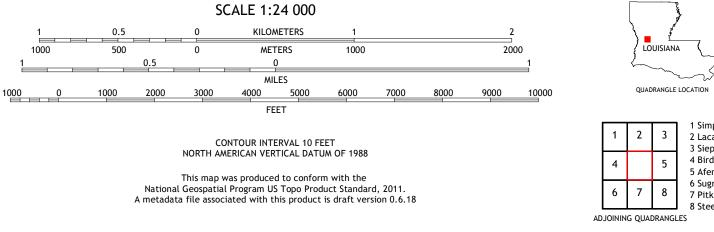
FULLERTON LAKE QUADRANGLE LOUISIANA - VERNON PARISH 7.5-MINUTE SERIES

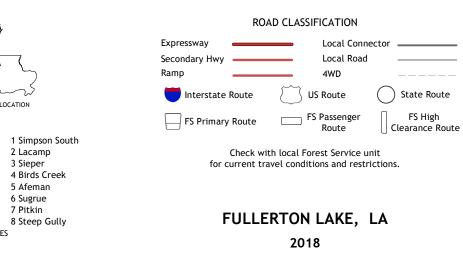




Produced by the United States Geological Survey North American Datum of 1983 (NAD83) World Geodetic System of 1984 (WGS84). Projection and 1 000-meter grid:Universal Transverse Mercator, Zone 15R ΜN 1 ĠΝ 0°59′ 17 MILS 1000 This map is not a legal document. Boundaries may be generalized for this map scale. Private lands within government reservations may not be shown. Obtain permission before 0.5 _____0°2′____ 1 MILS entering private lands. 2000 1000 1000 Imagery......NAIP, July 2015 - October 2015 Roads......U.S. Census Bureau, 2017 Roads within US Forest Service Lands.......FSTopo Data with limited Forest Service updates, 2017 Names......GNIS, 1980 - 2016 Hydrography......GNIS, 1980 - 2016 Hydrography.....National Hydrography Dataset, 2002 - 2018 Contours.....Nultiple sources; see metadata file 2017 Public Land Survey System.......BLM, 2015 Wetlands......FWS National Wetlands Inventory 1974 - 2010 UTM GRID AND 2017 MAGNETIC NORTH DECLINATION AT CENTER OF SHEET U.S. National Grid 100,000 - m Square ID wo

> Grid Zone Designatio 15R





NSN. 7 6 4 3 0 1 6 3 6 8 9 4 7 NGA REF NO. US GSX24 K 1 6 5 6 9