
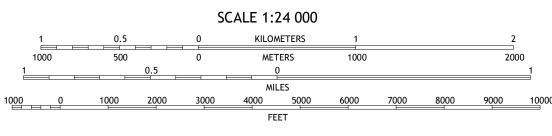



Produced by the United States Geological Survey North American Datum of 1983 (NAD83) World Geodetic System of 1984 (WGS84). Projection and 1 000-meter grid:Universal Transverse Mercator, Zone 16R This map is not a legal document. Boundaries may be generalized for this map scale. Private lands within government reservations may not be shown. Obtain permission before entering private lands. Imagery.... Roads..... Names..... Hydrography..... Contours.....MulNational Hydrography Dataset, 2013 - 2018National Elevation Dataset, Not AvailableMultiple sources; see metadata file 2014 - 2016 Wetlands... ..FWS National Wetlands Inventory 1988 - 2009

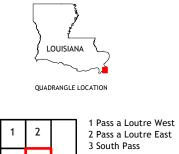


Grid Zone Designation



This map was produced to conform with the National Geospatial Program US Topo Product Standard, 2011. A metadata file associated with this product is draft version 0.6.18





ADJOINING QUADRANGLES

4 South of South Pass

