


Produced by the United States Geological Survey

North American Datum of 1983 (NAD83) World Geodetic System of 1984 (WGS84). Projection and 1 000-meter grid:Universal Transverse Mercator, Zone 15S\15R

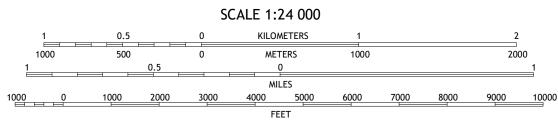
generalized for this map scale. Private lands within government reservations may not be shown. Obtain permission before

This map is not a legal document. Boundaries may be

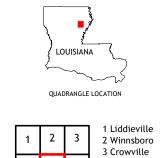


Grid Zone Designati

15S 32°N







ADJOINING QUADRANGLES

4 Fort Necessity 5 Como

6 Extension 7 Wisner

8 Oakley



Secondary Hwy -

ROAD CLASSIFICATION

Local Connector \_\_\_\_\_

Local Road

4WD