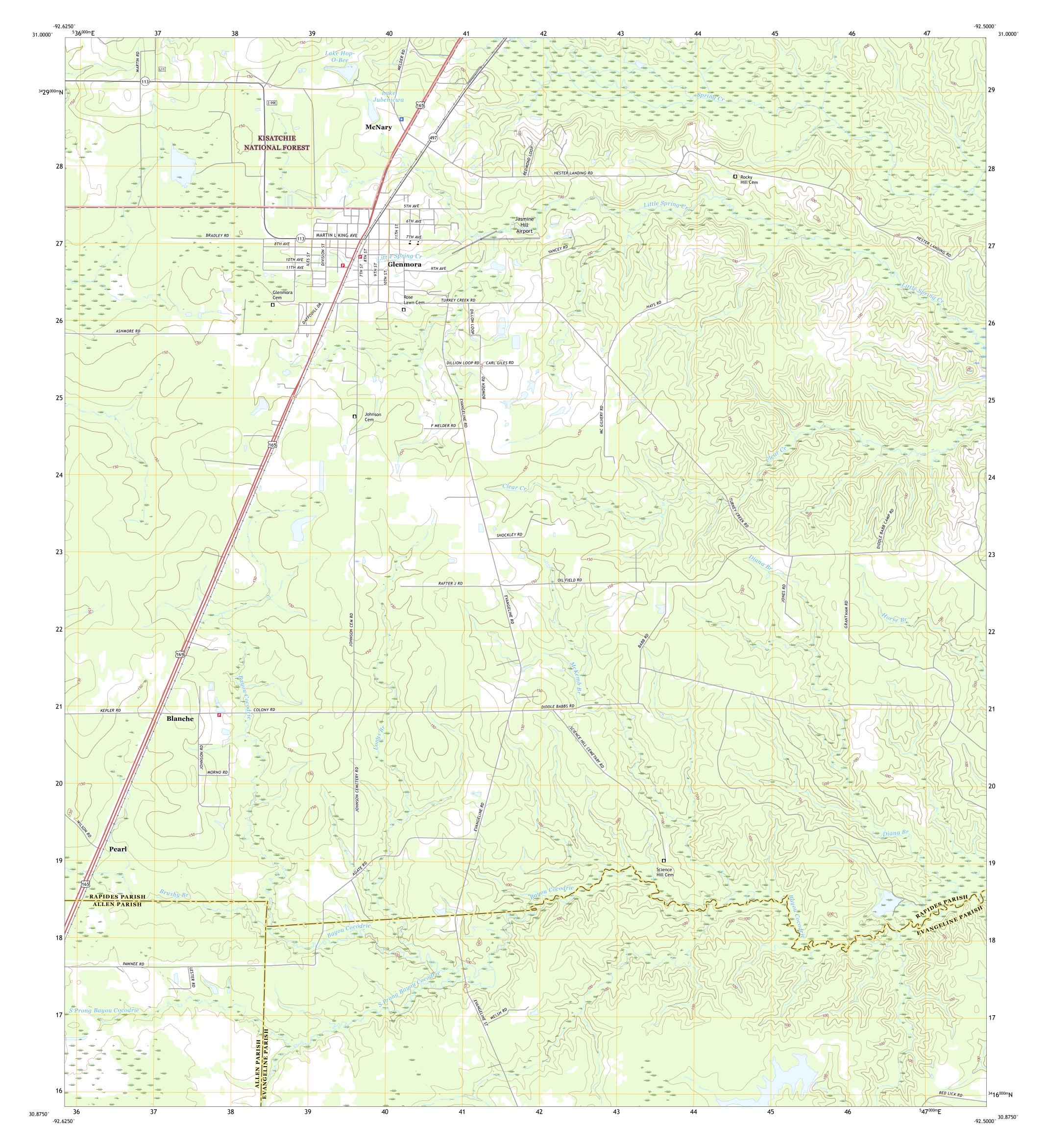


U.S. DEPARTMENT OF THE INTERIOR U.S. GEOLOGICAL SURVEY



USEST SEPARCE USEST SEPARCE

GLENMORA QUADRANGLE LOUISIANA 7.5-MINUTE SERIES



Produced by the United States Geological Survey North American Datum of 1983 (NAD83) World Geodetic System of 1984 (WGS84). Projection and 1 000-meter grid:Universal Transverse Mercator, Zone 15R This map is not a legal document. Boundaries may be generalized for this map scale. Private lands within government reservations may not be shown. Obtain permission before entering private lands.

Imagery......NAIP, August 2015 - October 2015 Roads......U.S. Census Bureau, 2017 Roads within US Forest Service Lands.......FSTopo Data with limited Forest Service updates, 2017 Names......GNIS, 1980 - 2017 Hydrography......Sational Hydrography Dataset, 2002 - 2018 Contours.....National Elevation Dataset, 2008 Boundaries.....Multiple sources; see metadata file 2017 Public Land Survey System.......BLM, 2015 Wetlands......FWS National Wetlands Inventory 1974 - 1982

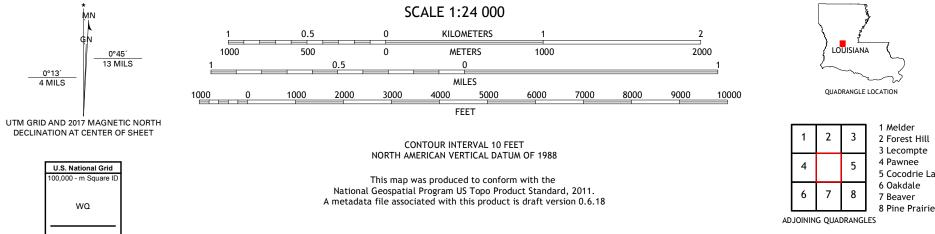
ΜN 1

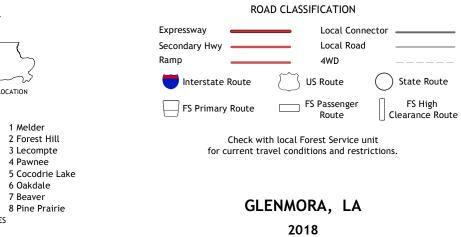
ĠΝ

wo

Grid Zone Designatio 15R

_____0°13′ _____4 MILS





5

8

3 Lecompte

4 Pawnee

6 Oakdale

7 Beaver

8 Pine Prairie

