
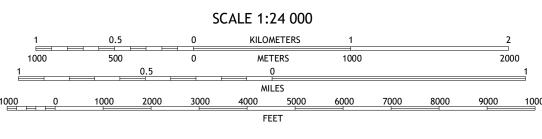


Produced by the United States Geological Survey

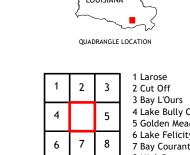


U.S. National Grid 100,000 - m Square ID

Grid Zone Designation



CONTOUR INTERVAL 5 FEET
NORTH AMERICAN VERTICAL DATUM OF 1988



ADJOINING QUADRANGLES

ROAD CLASSIFICATION

US Route

Secondary Hwy -

Interstate Route

Ramp

Local Road

4WD