


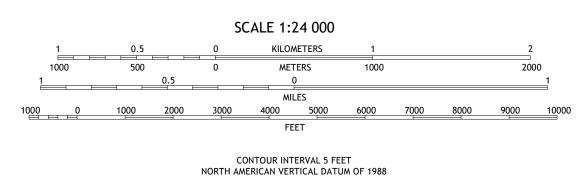
...FWS National Wetlands Inventory Not Available

Wetlands....

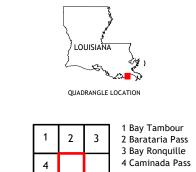


YN BT

90°W



This map was produced to conform with the National Geospatial Program US Topo Product Standard.



ADJOINING QUADRANGLES

