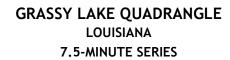
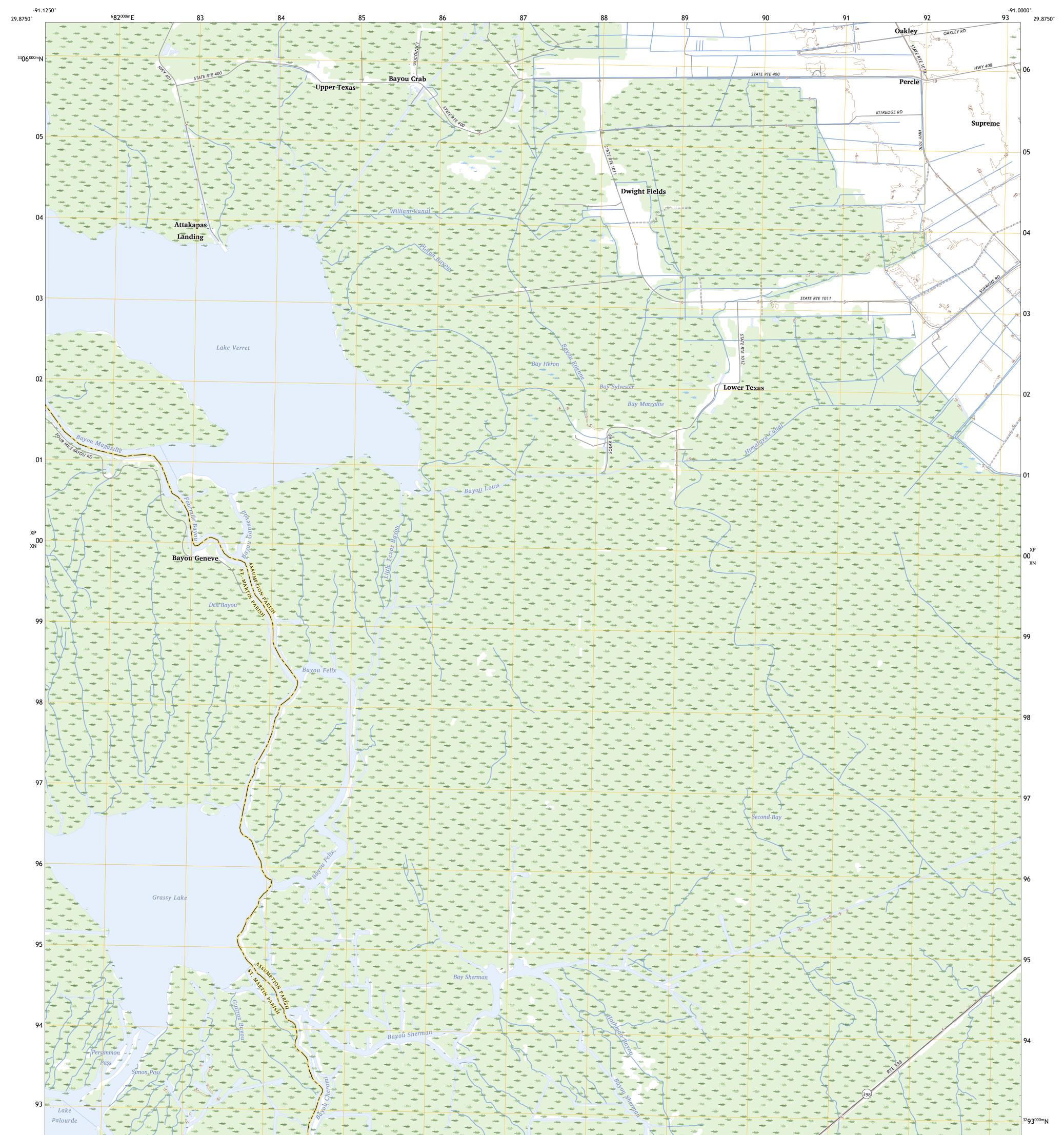
The National Map US Topo

U.S. DEPARTMENT OF THE INTERIOR

U.S. GEOLOGICAL SURVEY

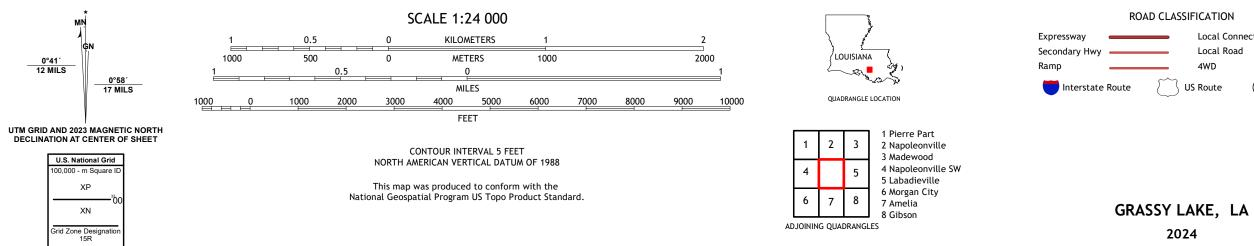
Science for a changing world







**Produced by the United States Geological Survey** North American Datum of 1983 (NAD83) World Geodetic System of 1984 (WGS84). Projection and 1 000-meter grid:Universal Transverse Mercator, Zone 15R This map is not a legal document. Boundaries may be generalized for this map scale. Private lands within government reservations may not be shown. Obtain permission before entering private lands entering private lands.





2024

